ALEXANDRA HAMANN REINHOLD LEINFELDER MAKI SHIMIZU



## A GOLDEN SPIKE FOR THE ANTHROPOCENE



## What is time?

What may come to mind is the time o day, the calendar, or our lifetimes. In physics, time is a dimension which bound to space – sometimes moves fast, sometimes slow, but always in the same direction, from the past into the future. In our own perception, too, the are hours that fly by and minutes that seem endless.

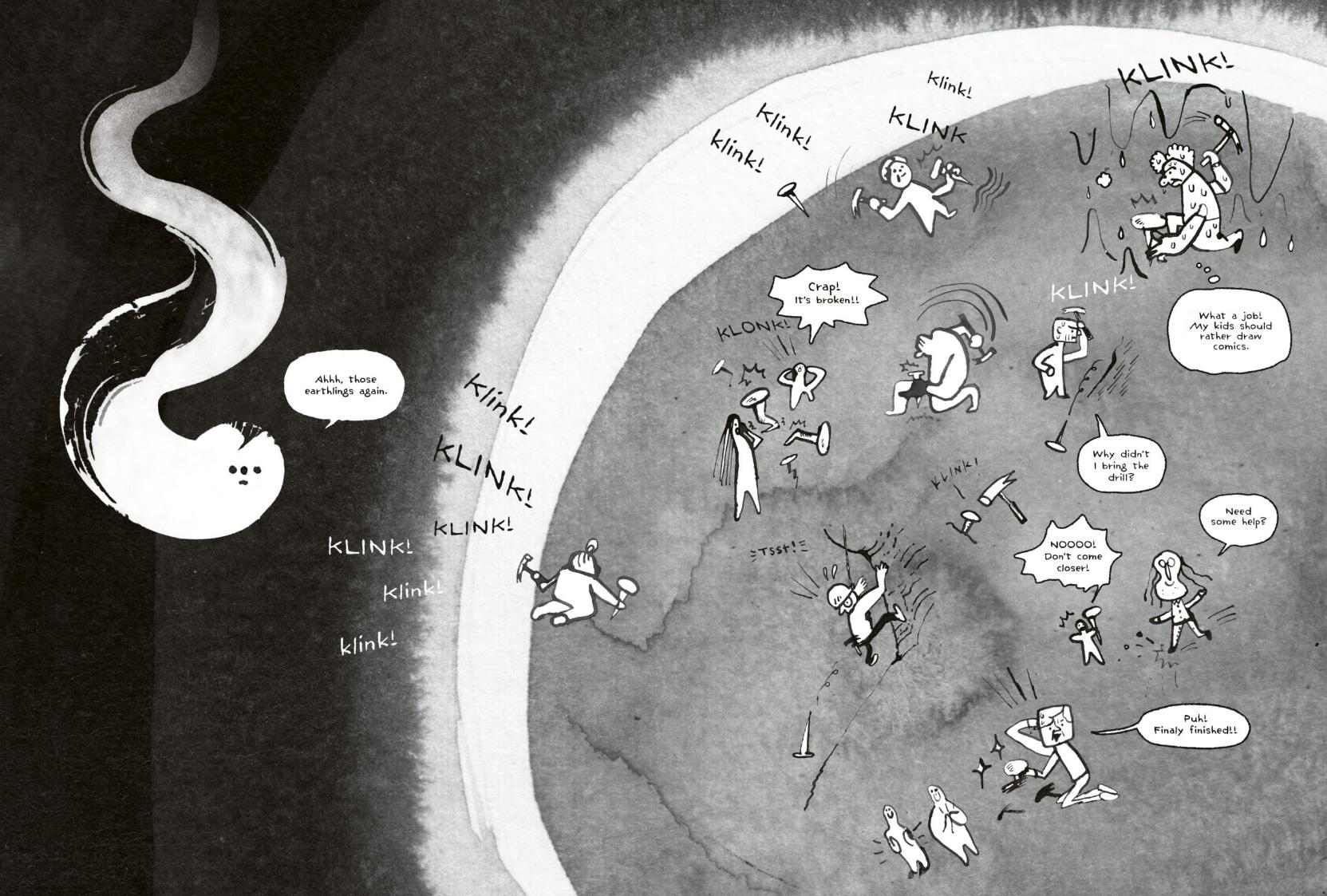
There are moments when we think th time stands still and everything happens simultaneously. In her book "Tim fulness", Marcia Bjornerud describes moment when she stood alone in a pl that showed no signs of time. It seem like time needs to be visible in one wa or another. But at the same time, she was standing on a piece of land with a long history behind it, from the forma tion of the Earth 4.5 billion years ago the time she was there. Below her mil lions of years, above her an even older universe – perceivable in one single moment.


Most of us aren't aware of our own connection to the long processes of Earth's history. We can barely picture our own lifetime and that of one or two generations before and after us. Meanwhile, we are using resources that reach deep into Earth history and in doing so we are changing the Earth system far into the future. Terms like "Deep Time" and "The Long Now" are more foreign to us than the space that surrounds us. We all know the seven

of	continents, but have no idea which time epochs our Earth has passed through.
:he	Now a new age is being established, the Anthropocene.
ne nere nt	Who is doing this and why are they doing it? How are time periods defined and what distinguishes them from another?
	How can this process help us develop a deep understanding of the world we live
hat	in so that we can create a sustainable
-	and just future - for ourselves, for our
ne-	children and grandchildren, and for all
а	generations that will come after us?
lace	
ns	We will try to answer these question
ay	here, but there is one thing that can be
9	said already: We can't change the past,
а	but the future lies in our hands.
a-	
to	
il–	Alexandra Hamann and
er	Reinhold Leinfelder

The content of this science graphic novel is largely based on University course lectures and research on the Anthropocene by Reinhold Leinfelder at Freie Universität Berlin and his membership work within the Anthropocene Working Group.









It all started with a guy called Nicolaus Steno. Before he came along I was free.

# THE FORMIDABLE PARLIAMENT OF TIME

I don't think it's cool ...

DEJONIAN

To understand what is

going on, we have to go back in time a bit.

J Solden spike

### Devonian-Carboniferous Boundary

La Serre, France 1977

The division of time into different ages follows a deeply human demand for order.





(At that time it was believed that the Earth was created by God in 3761 BC\* in 7 days.)

\* AD: Anno Domini (after Christ was born) \* BC: before Christ Beautiful is what we see. More beautiful is what we know. Most beautiful by far is what we don't.

Nicolaus Steno<sup>2</sup>

Universal scholar and Catholic priest 1638 - 1686

> Wilhelm von Humboldt called him the "father of geology". By the way, Steno was beatified by Pope John Paul II in 1988.


to a

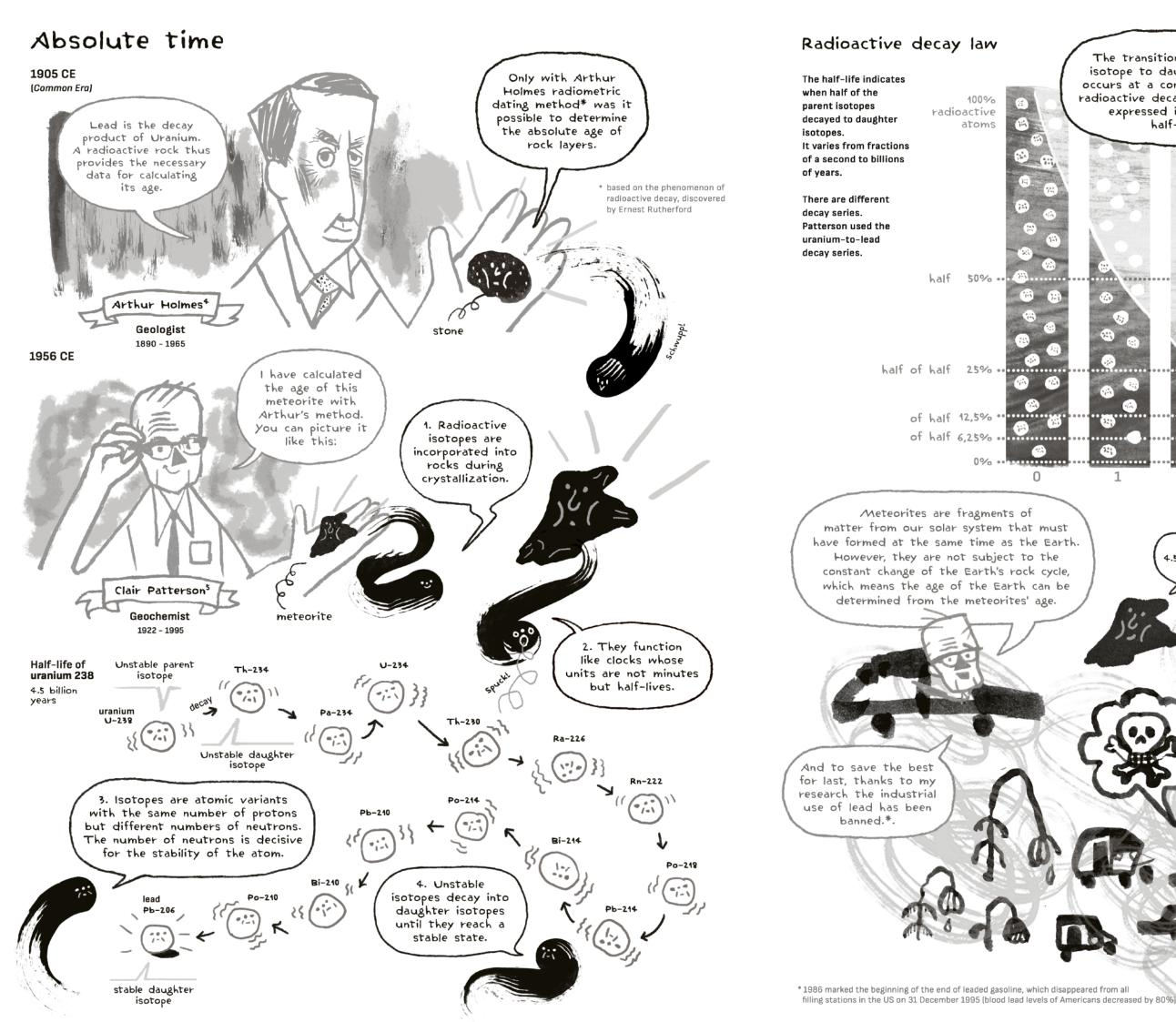
13-


and my i


I am the founder of modern stratigraphy\*. He took a closer look at the Appennines\*\* and worked out two important principles. \* Stratigraphy: subfield of geology with the aim of defining a temporal and spatial order of the rock layers (strata = layer).

\*\* Appeninnes: moiuntain range in Italy





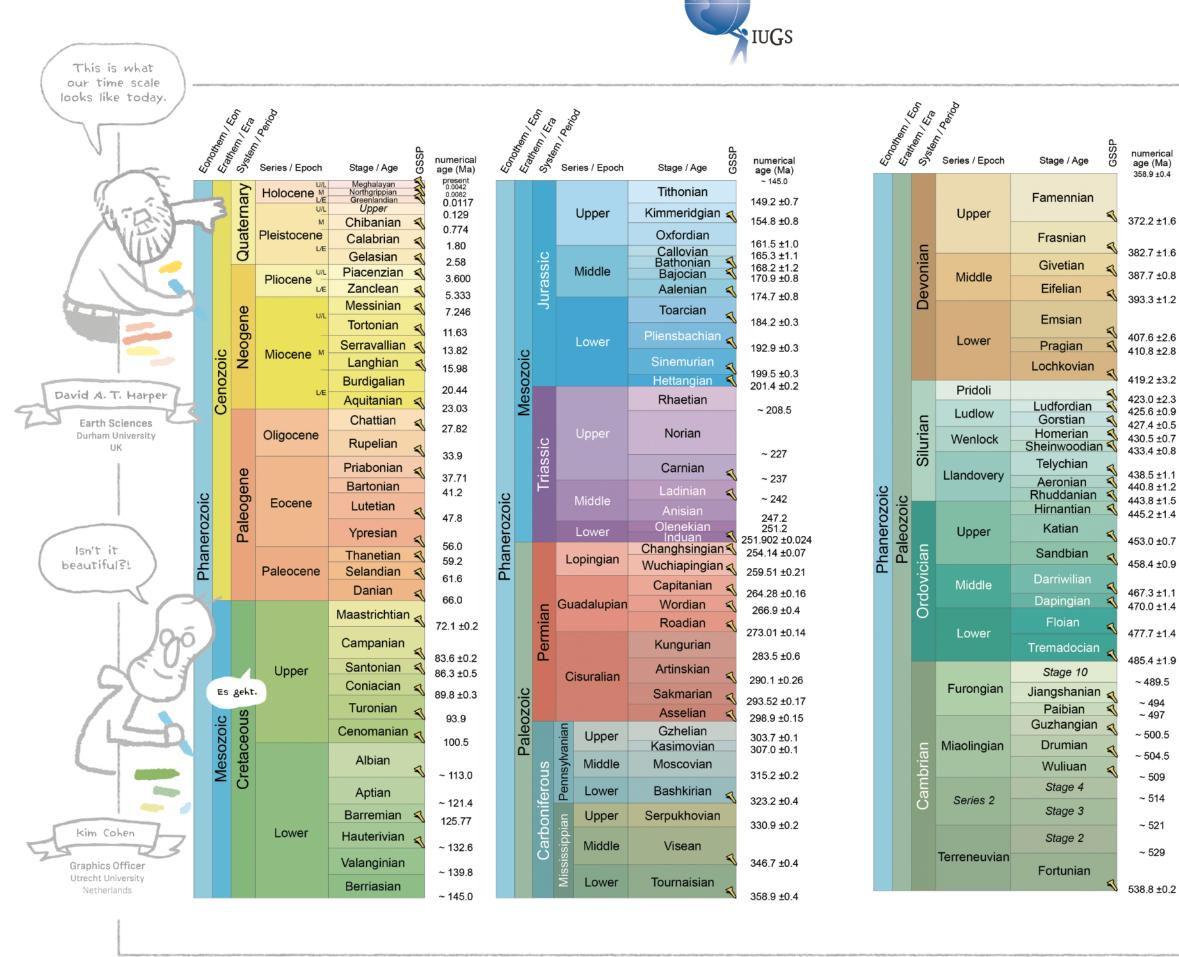




### INTERNATIONAL CHRONO STRATIGRAPHIC CHART<sup>8</sup> v2023/06

International Commission on Stratigraphy

### www.stratigraphy.org



			There are still a few blind spots. We're		
	Eonothe	Leanen Eanen E	System, Period	<ul> <li>✓</li> <li>✓</li></ul>	working on it.
Precambrian	Proterozoic	Neo- proterozoic	Ediacaran s Cryogenian Tonian	<ul> <li>~ 635</li> <li>~ 720</li> </ul>	Munch 000
		Meso- proterozoic	Stenian Ectasian Calymmian	<ul> <li>1000</li> <li>1200</li> <li>1400</li> </ul>	Shuzhong Shen Earth Sciences
		Paleo- proterozoic	Statherian Orosirian Rhyacian Siderian	<ul> <li>1600</li> <li>1800</li> <li>2050</li> <li>2300</li> </ul>	
	Archean	Neo- archean		<ul><li>2500</li><li>2800</li></ul>	Nanjing University China
		Meso- archean			Space and time do not correspond
		Paleo- archean		3200	on your chart at all! The longest time
		Eo- archean		·:•	periods get the least amount of space.
Lat	На	dean		4567	

Units of all ranks are in the process of being defined by Global Boundary Stratotype Section and Points (GSSP) for their lower boundaries, including those of the Archean and Proterozoic, long defined by Global Standard Stratigraphic Ages (GSSA). Italic fonts indicate informal units and placeholders for unnamed units. Versioned charts and detailed information on ratified GSSPs are available at the website http://www.stratigraphy.org. The URL to this chart is found below.

Numerical ages are subject to revision and do not define units in the Phanerozoic and the Ediacaran; only GSSPs do. For boundaries in the Phanerozoic without ratified GSSPs or without constrained numerical ages, an approximate numerical age ( $\sim$ ) is provided.

Ratified Subseries/Subepochs are abbreviated as U/L (Upper/Late), M (Middle) and L/E (Lower/Early). Numerical ages for all systems except Quaternary, upper Paleogene, Cretaceous, Jurassic, Triassic, Permian, Cambrian and Precambrian are taken from 'A Geologic Time Scale 2012' by Gradstein et al. (2012), those for the Quaternary, upper Paleogene, Cretaceous, Jurassic, Triassic, Permian, Cambrian and Precambrian were provided by the relevant ICS subcommissions.

Colouring follows the Commission for the Geological Map of the World (www.ccgm.org)



Chart drafted by K.M. Cohen, D.A.T. Harper, P.L. Gibbard, N. Car (c) International Commission on Stratigraphy, June 2023

To cite: Cohen, K.M., Finney, S.C., Gibbard, P.L. & Fan, J.-X. (2013; updated) The ICS International Chronostratigraphic Chart. Episodes 36: 199-204.

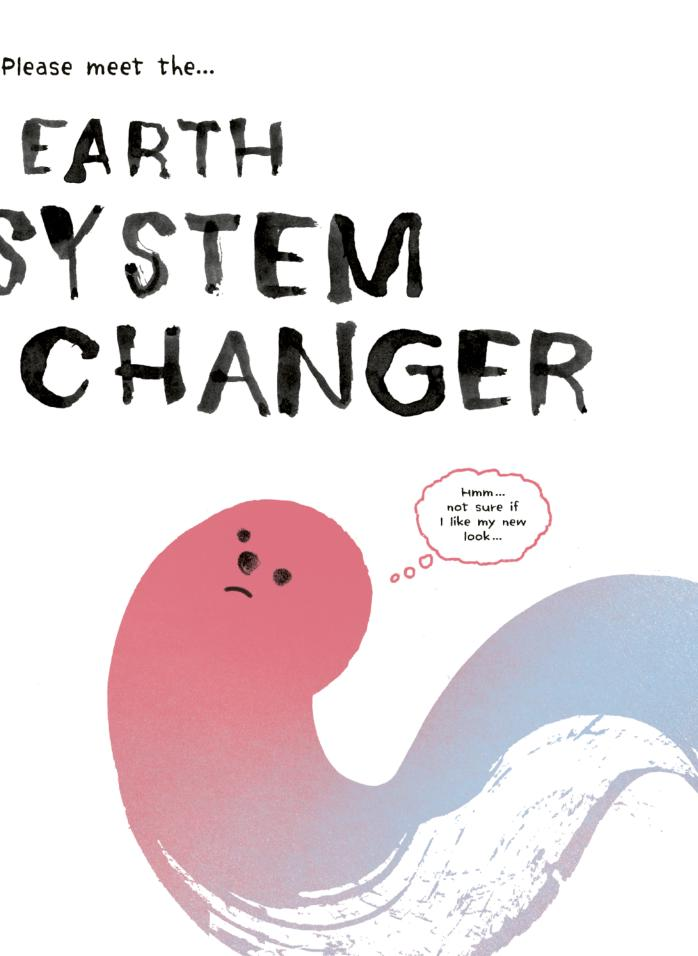
URL: http://www.stratigraphy.org/ICSchart/ChronostratChart2023-06.pdf


Everything is relative. Philip Gibbard Quaternary geologist University of Cambridge




Please meet the ...

# EARTH SYSTEM









This process gave way to another one: the creation of banded iron ore. First the iron bacteria have consumed all the oxygen. Only later, when there was no more iron available, oxygen was released into the atmosphere. The massive amounts of oxygen - first in the oceans and later also in the atmosphere - had a toxic effect on 0 many of the creatures at that time. As a result, the newly developing organisms had to adapt to the new conditions which in the course of time turned out 00 to be veeeery beneficial for life. Yeah. We create 90% of the iron ore 00 Phew, that that earthlings will use stuff is really hard to digest! later, just by consuming oxygen and bivalent Out comes 00 iron. trivalent iron. Ø 00 00 Fe 00 2-Valent iron<sup>9</sup> 00 00 iron bacteria Valent iron9 0 C 14 00 Depending on how much oxygen was available, sometimes red, sometimes gray iron ore was deposited. This is how the banded iron ores were formed.

00





A little later, some 200 million years ago, another source of energy has formed: crude oil\*. Its energy was stored in microorganisms called plankton.

\* The European deposits are from the Jurassic and Cretaceous periods.

When we die our bodies sink to the bottom of the sea.

> Crude oil becomes the lifeblood of earthlings' mobile system.


and some are animals

Dead plankton sinks to the ground and forms digested sludge, broken down by bacteria. Muddy sediment layers are deposited on top. The complete exclusion of oxygen prevents the decomposition of the organic material. With the help of pressure and heat, the hydrocarbon components of petroleum are formed.

solar en

We float in the water. Some of us

are plants ...



At the beginning of the Holocene there was about 280 ppm CO<sub>2</sub> in the atmosphere that created a nice and stable greenhouse. Since the planet just went through an iceage it got a little bit warmer, which meant perfect conditions for settling down.

> Thank goodness, we can finally rely on a stable climate. Let's cultivate grain\* and domesticate grass-eating animals.

Animals are useful in two ways: They help with the hard work in the fields and you can eat them!

\* First emmer and einkorn, later maize, wheat, rice and rye. They all have one thing in common: they're grass!

We store food over the winter and can live in colder areas now.

> The aurochs was domesticated about 8000 years ago and is the precursor of the cattle we know today.

Today's complex ecosystems<sup>12</sup> were built in an interplay between inanimate and animate matter. All ecosystems together form the biosphere<sup>13</sup>.

Life is a constant flow of production, consumption and adaption. It takes a lot of energy to keep it going. Luckily, I can get free energy from the sun and store it in my plants.

SWEA

decomposers<sup>11</sup> nutrients are made available again through biochemical decomposition

> mineralic raw materials from rocks and soil, crushed and leached out by wheathering and erosion

> > rocks (Lithosphere)



Without the influence of humans, I am in a dynamic equilibrium. I can react to environmental changes and adapt, if necessary. Furthermore, I continue to develop evolutionarily. That takes a lot of time!

90%

#### BIOSPHERE

Quaternary <u>consumers</u> d on carnivores and herbivores



feed on carnivores

24

Carnivores

Herbivores

ed on herbivore

nary <u>consumer</u>

De Dez

oroducers of biomass<sup>14</sup> ely on inorganic substance

water

3

 $\bigwedge$ 

energy stored by biomass in kcal/m²/yr

> soils (Pedosphere)

ofitat

- 90%

5

In the history of Earth there have always been major upheavals that marked a new time interval.

One is happening right now!

At present, earthlings are refashioning the relationship between consumption and production – with heavy consequences ...



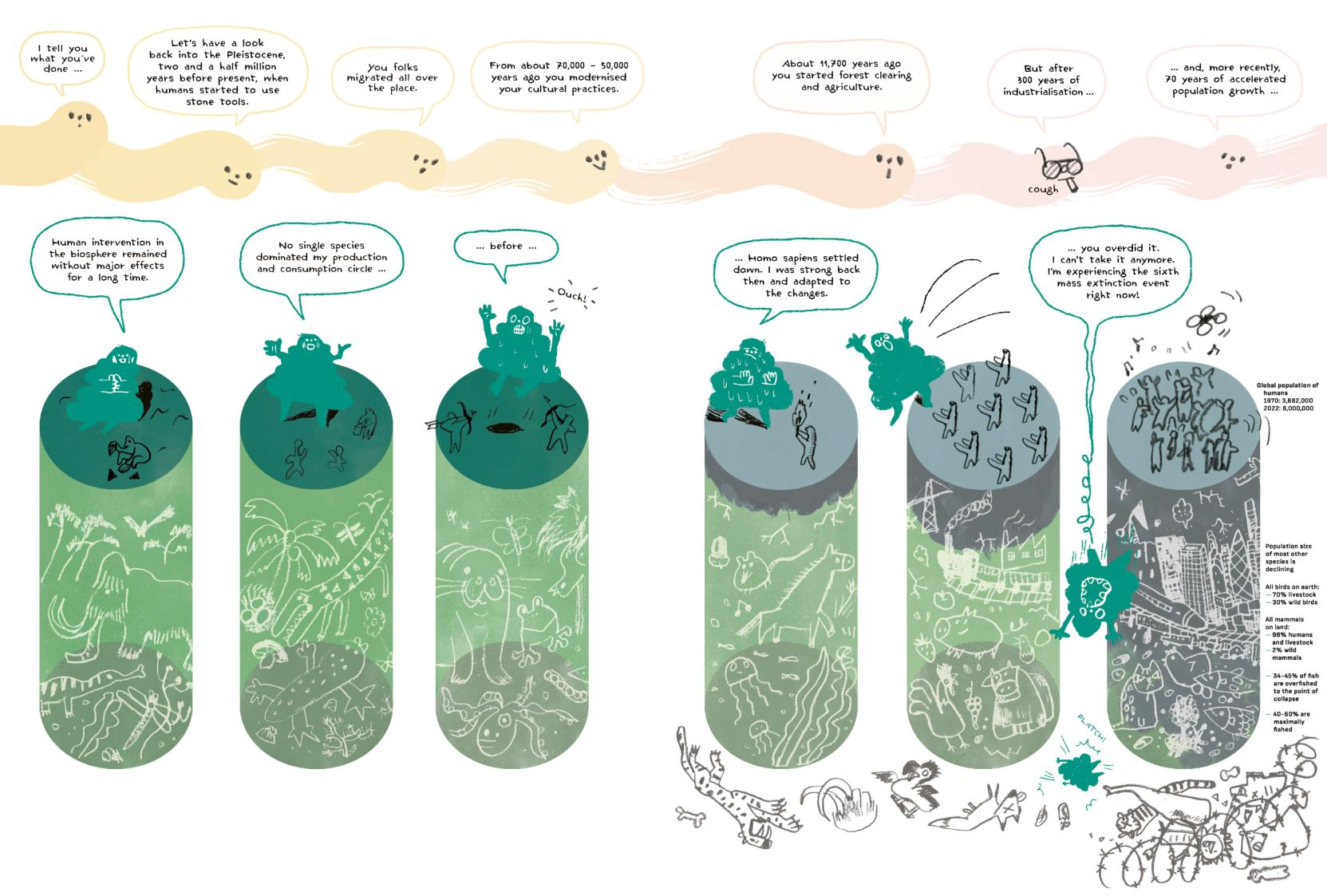
These changes are way too fast. I can't adapt anymore.

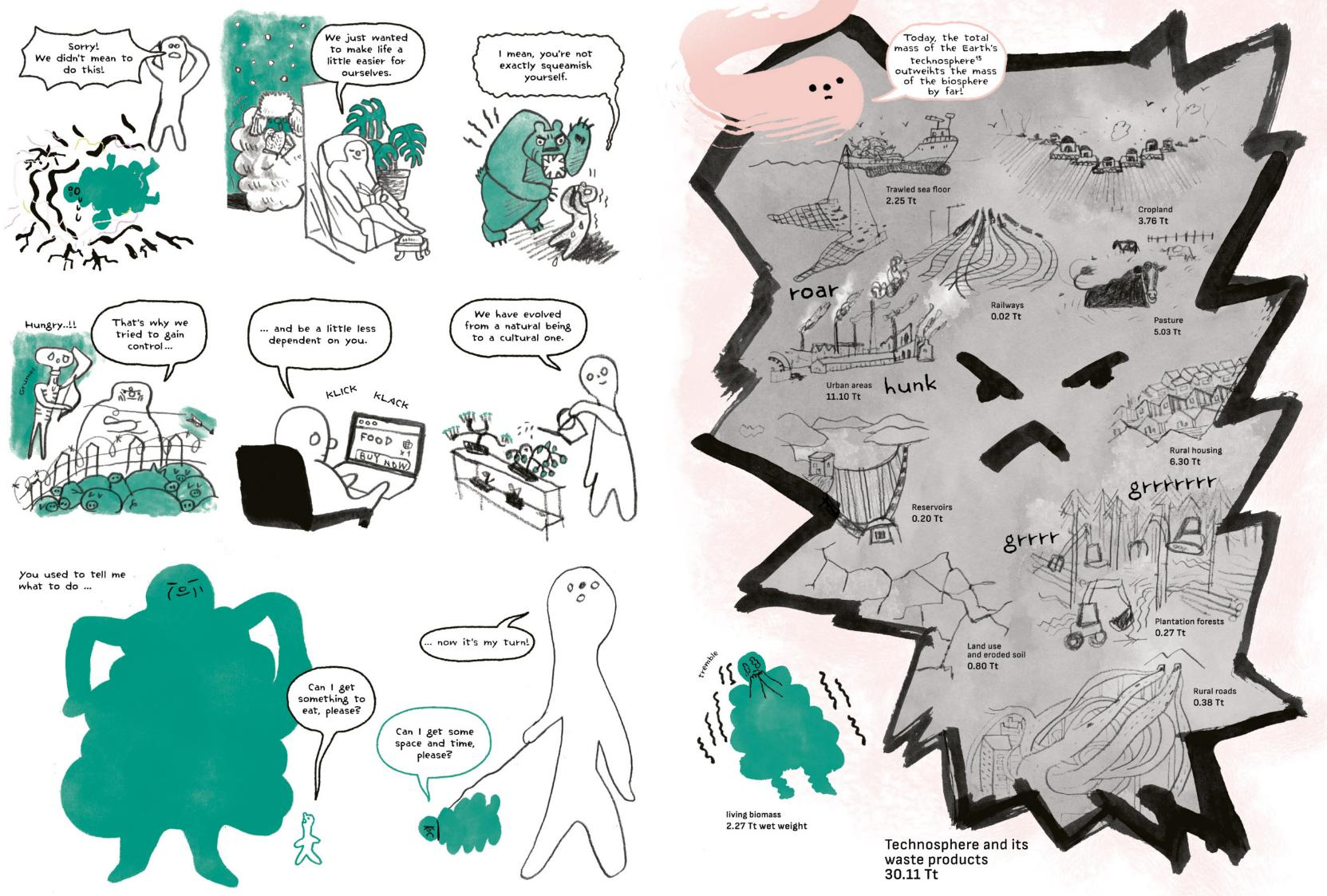


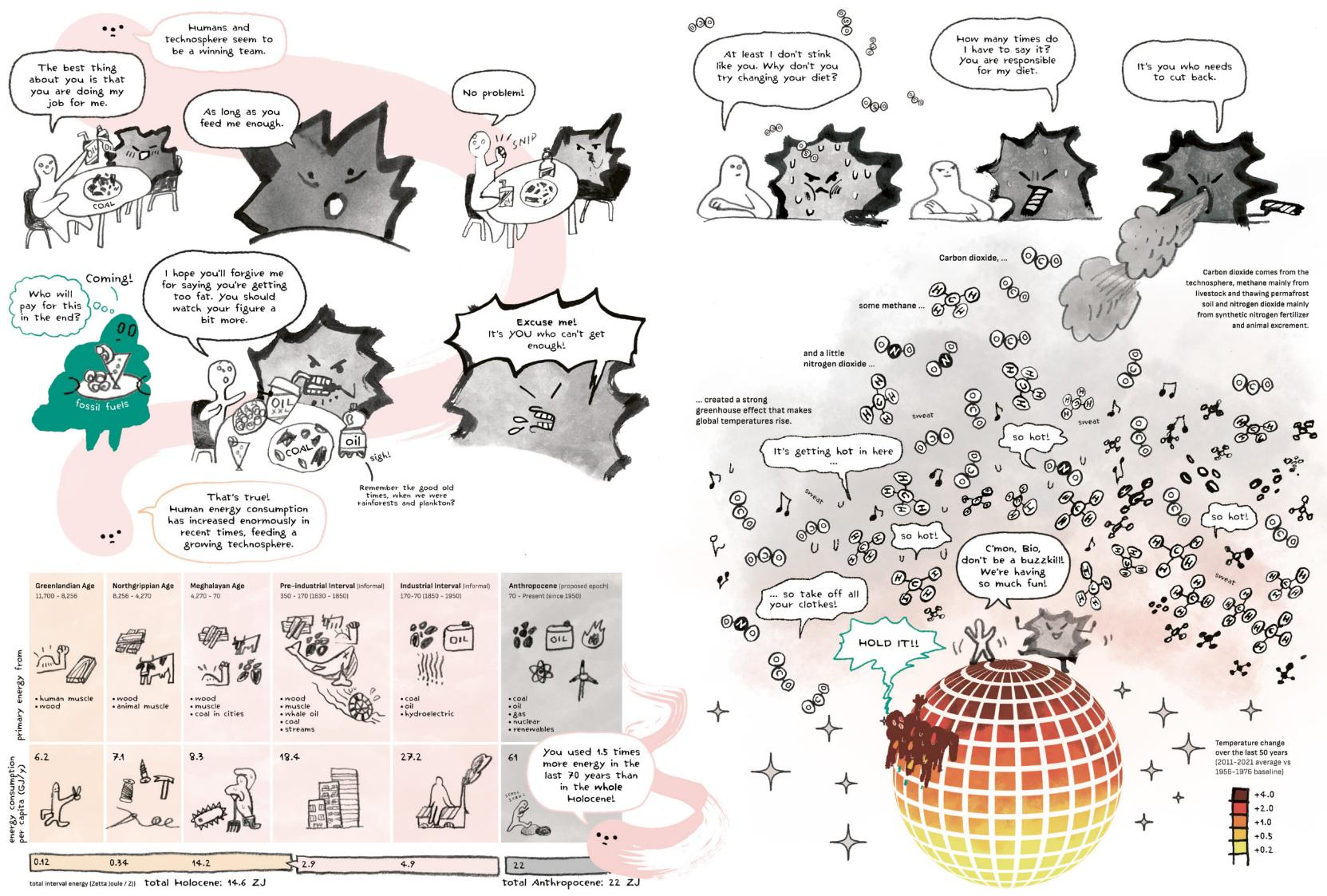
OH NO!

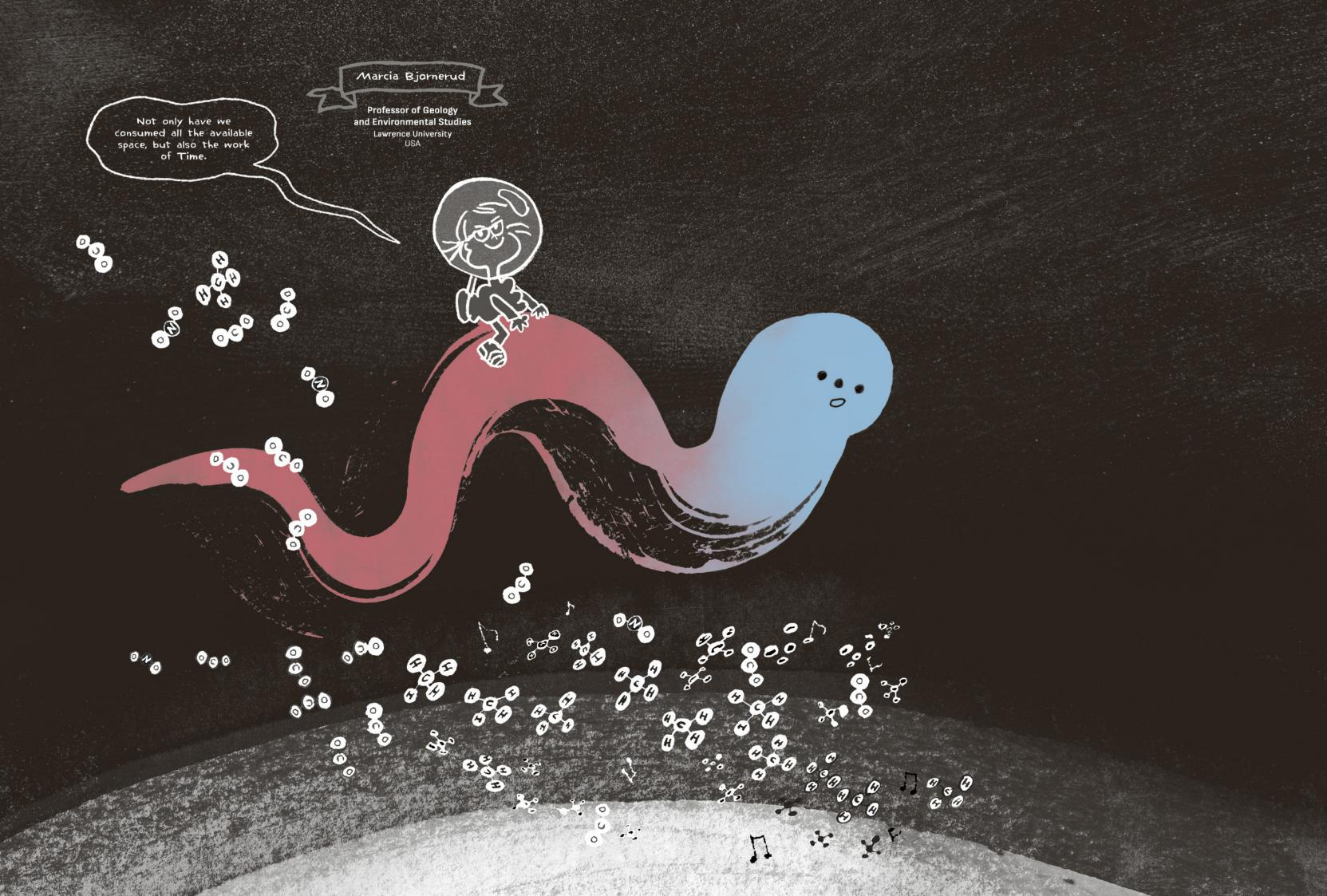


I'm sorry. I can't stand still!













You can already see this in the sediments.



It seems appropriate to assign the term 'Anthropocene' to the present, in many ways human-dominated, geological epoch, supplementing the Holocene — the warm period of the past 10-12 millennia.

W PARTANESSAN

During the past three centuries, the human population has increased tenfold to more than 6 billion and is expected to reach 10 billion in this century.

That was in 2002, today there are 8 billion earthlings.

About 30-50% of the planet's land surface is exploited by humans.

> Recent estimates suggest as much as 95% of the ice free landscape is influenced by humans in some way.

> > More than half of

all accessible fresh

water is used by

humankind.

Tropical rainforests disappear at a fast pace, releasing carbon dioxide and strongly increasing species extinction.

Dam building and river diversion have become commonplace.

Fisheries remove more than 25% of the primary production in upwelling ocean regions and 35% in the temperate continental shelf.

WOW

This really calls for a new epoch!

As of July 2022 worldwide over 35% of commercially exploited fish stocks are considered overfished and 60% as maximally exploited.

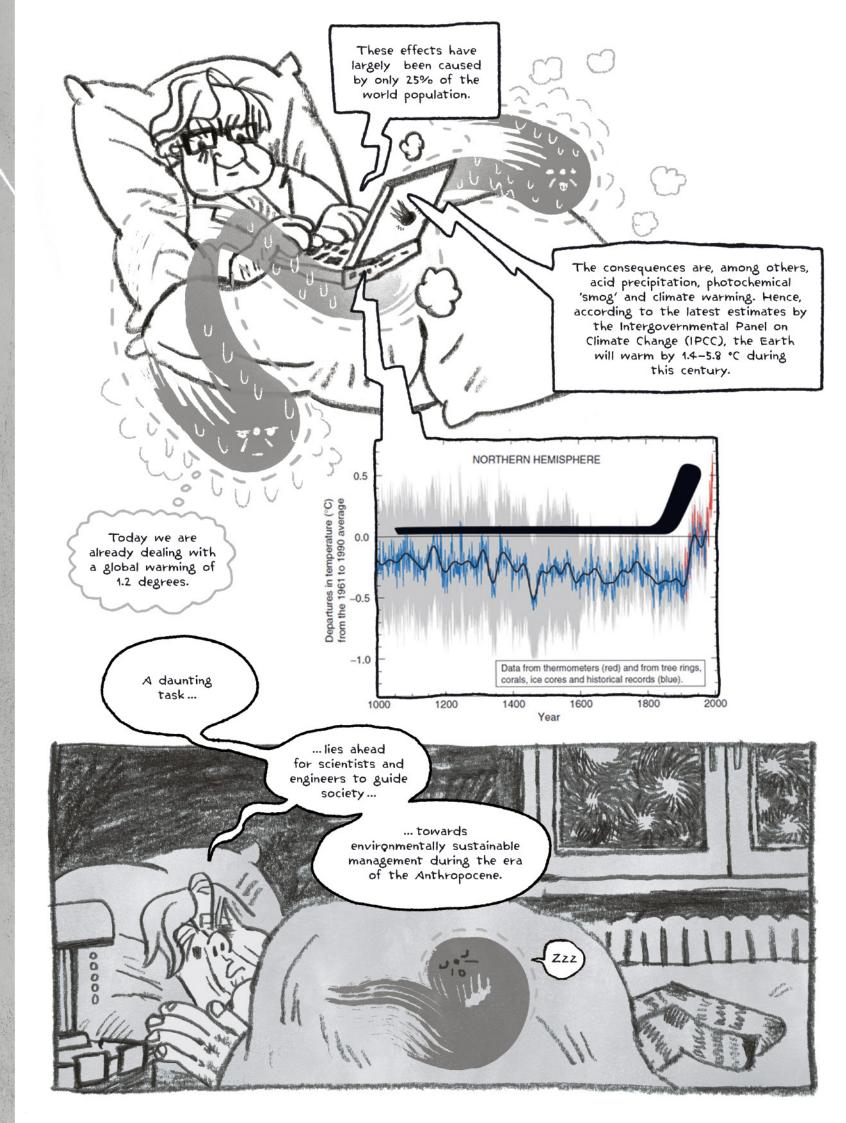
1


More nitrogen fertilizer is applied in agriculture than is fixed naturally in all terrestrial ecosystems. Methane producing cattle population has risen to 1.4 billion.

> Energy use has grown 16-fold during the twentieth century, causing 160 million tonnes of atmospheric sulphur dioxide emissions per year, more than twice the sum of its natural emissions.

Nitric oxide production by the burning of fossil fuel and biomass overrides natural emissions.

> Fossil-fuel burning and agriculture have caused substantial increases in the concentrations of 'greenhouse' gases carbon dioxide by 30% and methane by more than 100% — reaching their highest levels over the past 400 millennia, with more to follow.





\*Quaternary: a unit of time within the Cenozoic Era, beginning 2,588,000 years ago and continuing to the present day

The working group members are a multidisciplinary - but not very diverse! crowd of scientists.



An Zhisheng Geologist Earth system science Chinese Academy of Sciences



Andy Cundy Geologist Environmental Radiochemistry University of Southampton



Barbara Fiałkiewiczkoziel Geographer Adam Mickiewicz University



Peter Haff\*\* Geologist Technological Systems Duke University



Juliana Assunção Ivar do Sul Oceanologist Univ. Federal de Pernambuco



Agnieszka Gałuszka Geologist

Uniwersytetu Jana

Kochanowskiego



Irka Hajdas Geochronologist Radiocarbon Dating ETH Zürich



Catherine Jeandel Geochemical Oceanographer Fellow of the American Geophysical Union

\*\*Peter Haff sadly died in Feb 3, 2024



Anthony Barnosky Geologist, Ecologist Stanford University



Erle Ellis\* Geographer Environmental Systems University of Maryland



Philip Gibbard\* Quaternary Geologist University of Cambridge



Han Yong Ming Geochemist Earth Environment Chinese Academy of Sciences



Reinhold Leinfelder Geobiologist, Palaeontologist Freie Universität Berlin



Alejandro Cearreta Geologist, Micropaleontologist Universidade del País Vasco



Ian Fairchild Geographer Earth and Environmental Systems University of Birmingham



Jacques Grinevald Philosopher, Epistemologist, Historian Fellow Geological Society of London



Martin J. Head Stratigrapher, Marine Palynologist Brock University



Francine McCarthy Geologist Earth Sciences Brock University



Eric Odada Geologist

Environmental History Georgetown University



Soils and Forest Ecology

Duke University

Geographer Palaeolimnology London University College

Geologist



Will Steffen\* Emeritus Professor Earth System Science Australian National University



Davon Vidas **Research Professor** Director of the Law of the Sea Prog. Fridtjof Nansen Institute

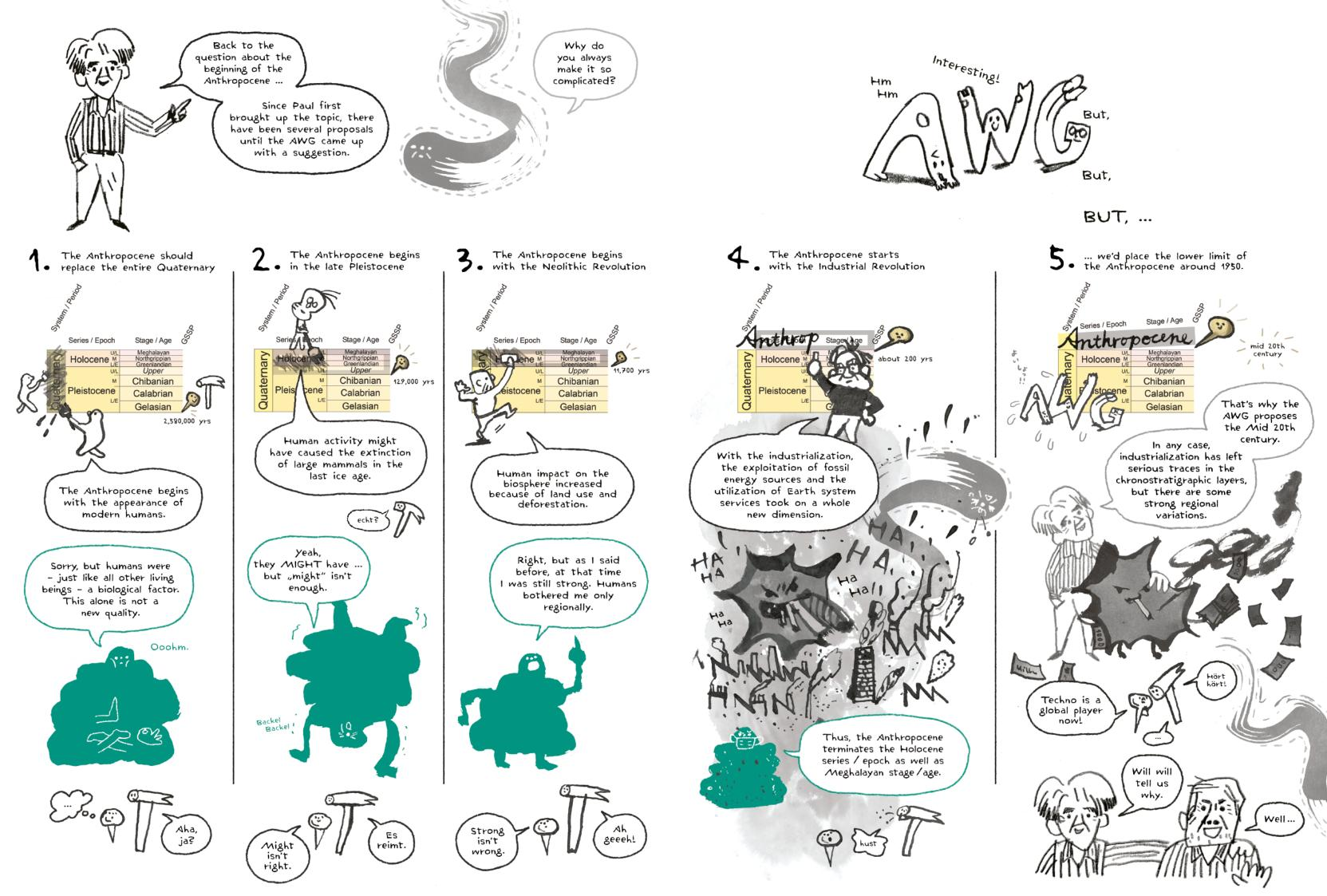


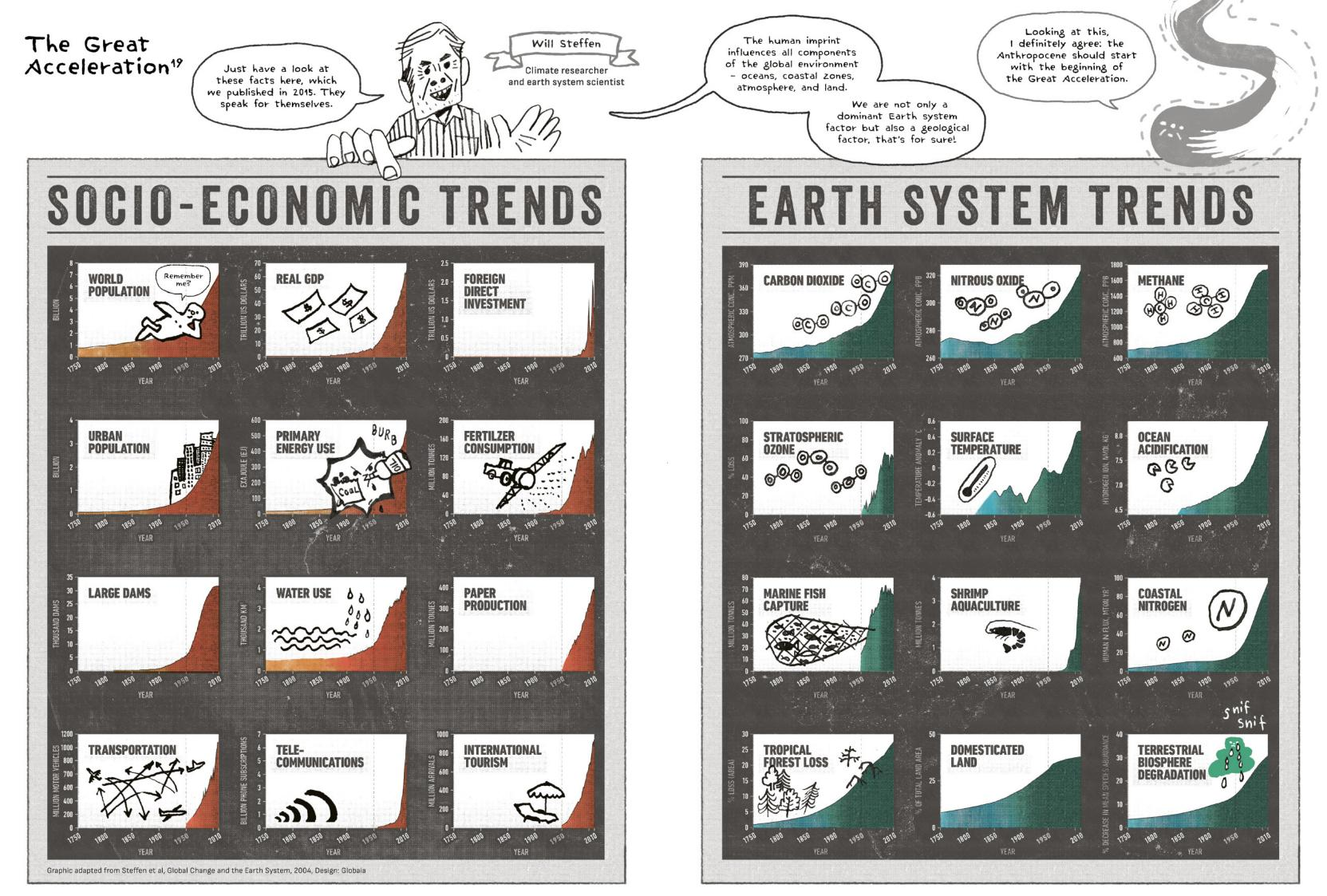
Scott Wing Geologist Curator of Paleobotany Smithonian Nat. Museum of Nat. History

\*members of the AWG until summer 2023



Neil Rose







### Primary marker for the Anthropocene

Plutonium-239

51

The primary marker for the Anthropocene has yet to be decided, but plutonium-239 seems promising.

> It appeared locally in 1945 CE from the atmospheric detonation of atomic (fission) devices, followed by a globally distributed and detectable signal in geological archives arising from the atmospheric testing of much higher yield thermonuclear (fusion) devices since 1952 CE.

1-1


Until then, there was no plutonium in the ground anywhere.

1-1

1-1

### Colin Waters

Geologist and chair of the AWG since 2020



November 1, 1952, Ivy Mike

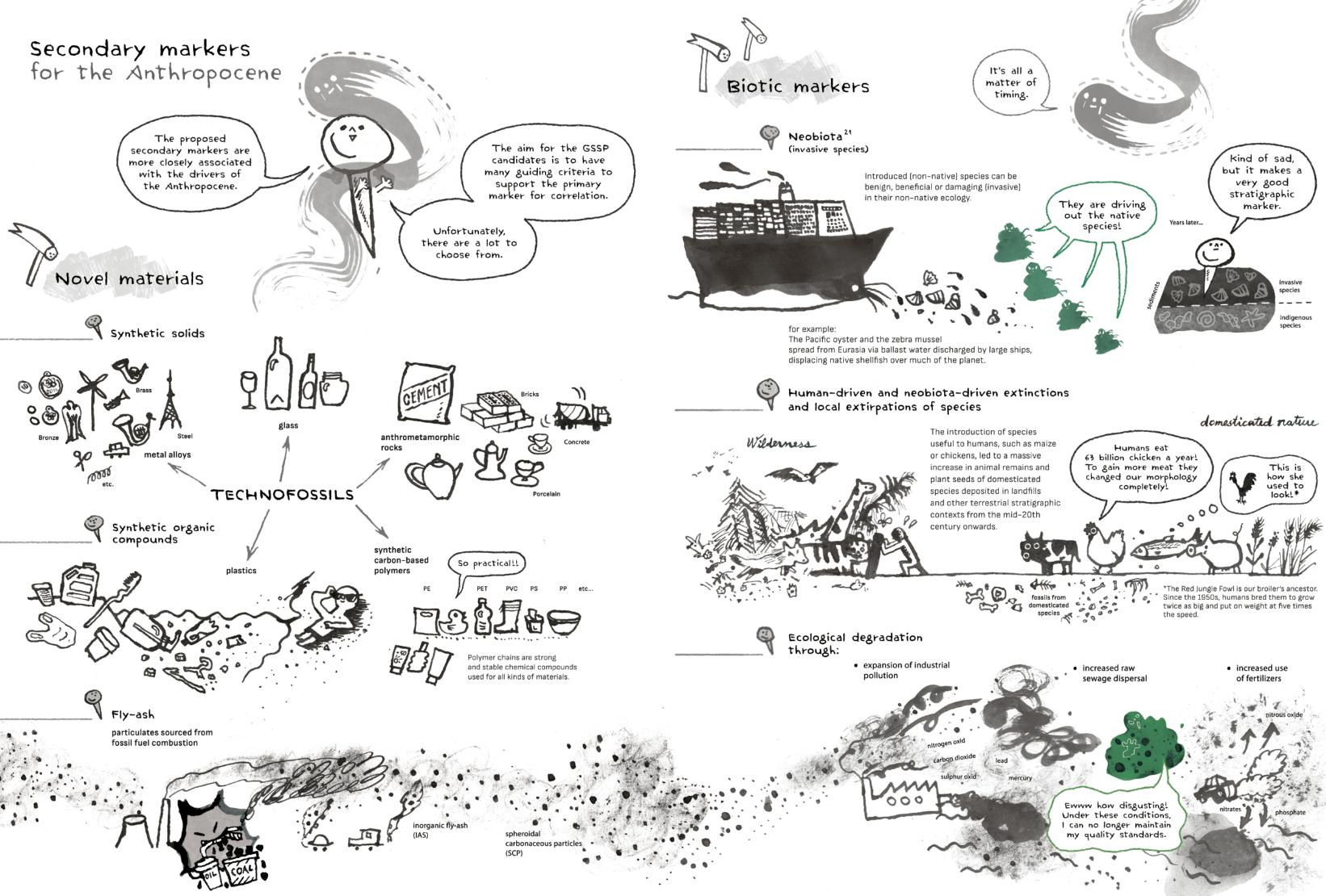
The United States tests its first ever thermonuclear device at Eniwetok Atoll in the South Pacific during Operation IVY. The Mike Shot yielded 10 megatons of TNT and was roughly 1000 times larger than the bomb dropped on Hiroshima seven years earlier. The Pacific island was completely destroyed and no longer exists. Nuclear weapons release plutonium isotopes. They are ejected into the atmosphere, dispersed across the globe via air currents and carried into the soil by rain. (ii)


1:1)

-1

1-1

1-1

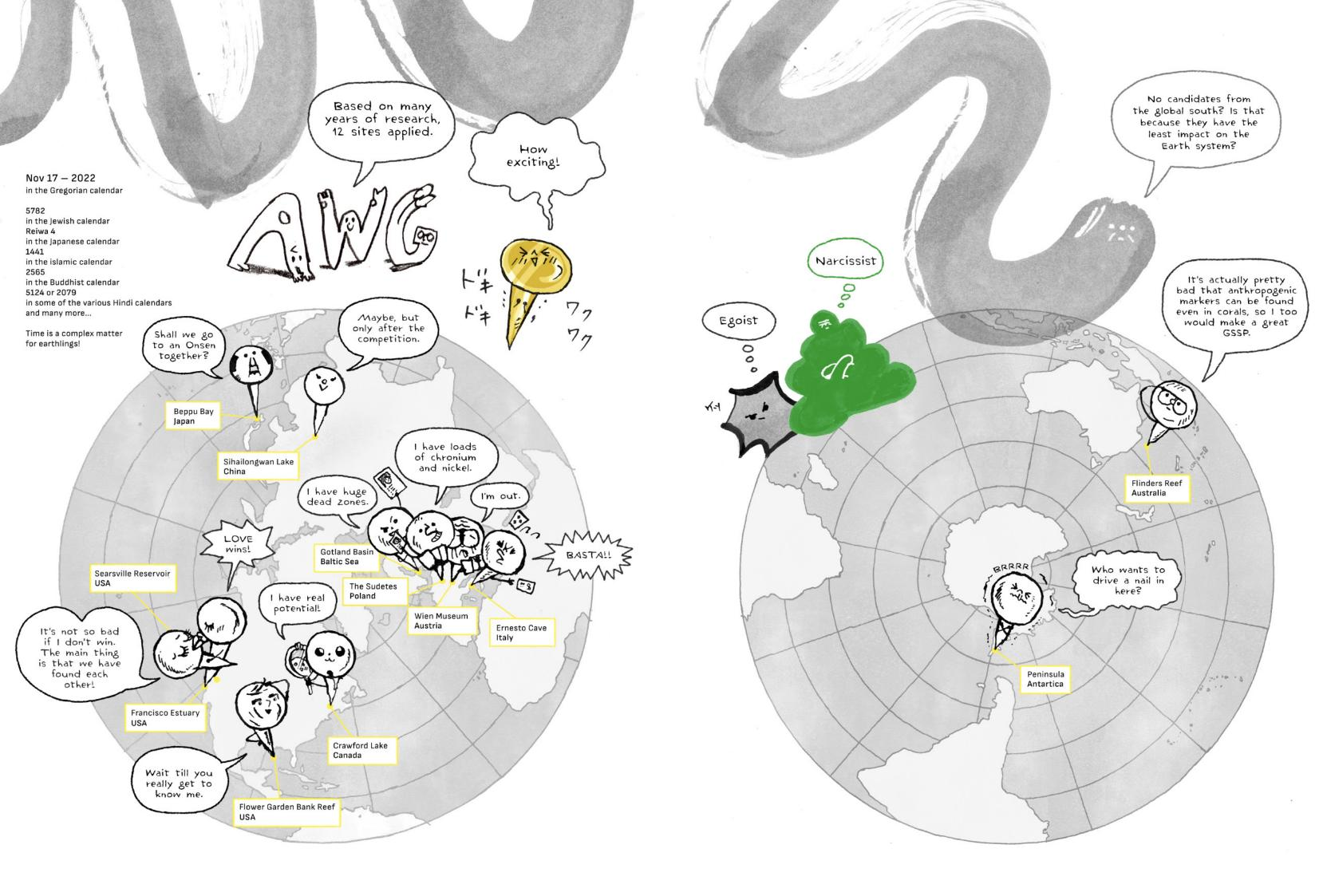


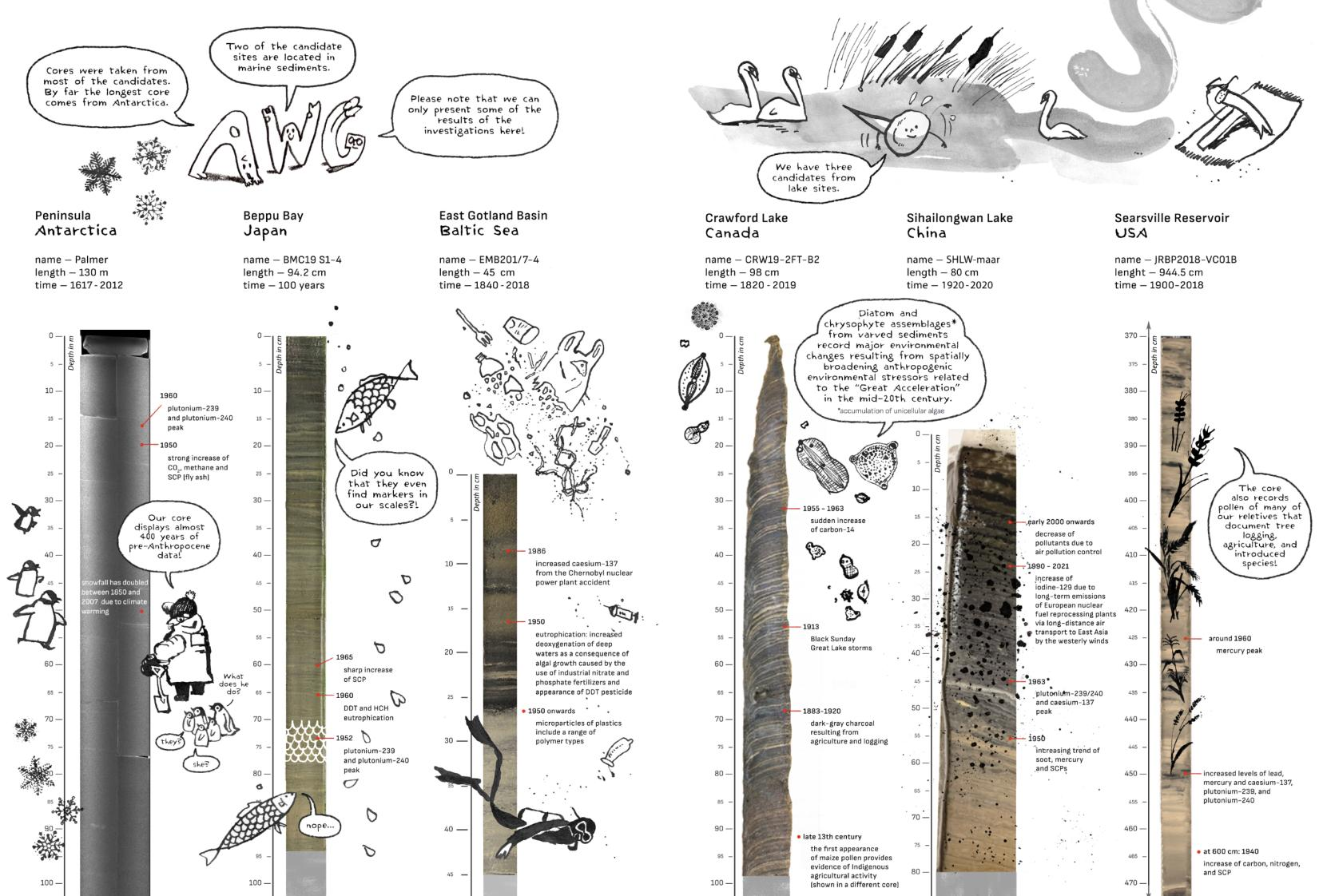




# THE CANDIDATES







One core is from a raised ombrotrophic peat bog.

The Sudetes

Poland

name – SNO

length – 50 cm

time - 1931 - 2020

What do

you say?

Will we

win?

1970

area

1950

1970s

1920

Germany

are indicative of

regional industry

SCPs and SAPs from

and peaking in the

chromium and nickel

1880s and peaking in

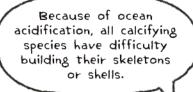
nickel ore smelting and

famous.

Two candidate sites are from coral reefs.

#### **Flinders Reef** Australia

name – FLI01A and FLI05A length - 300 cm and 50 cm time - 1708 - 1992 / 1835 - 2017



Warming of the oceans leads to coral bleaching. Too strong, too long, too often = death

FL105/

FLI01A

around 2000 most acidic pH level due to more CO. in the water

> 1950 carbon-14 levels rise dramatically around the 1950s and peak in 1975 due to aboveground nuclear bombs tests

1850 changes in ocean temperature seen through oxygen isotopes and strontium/calcium ratios starting in the

1850s and accelerating in the 1970s



name – OFWFGB3-1 length – 174 cm time - 1752 - 2005

> ttle rattle N

Path There is no more oxygen! We're Path suffocating!

> 1960 increase of

1

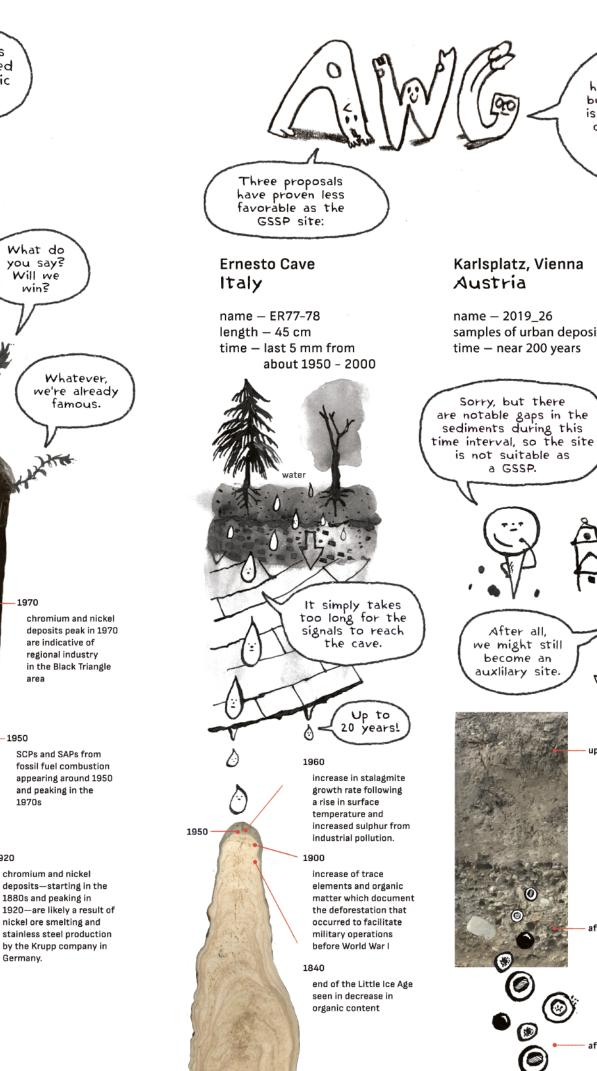
1970

nitrogen - runoff from agricultural fields - leading to eutrophication and dead zones22

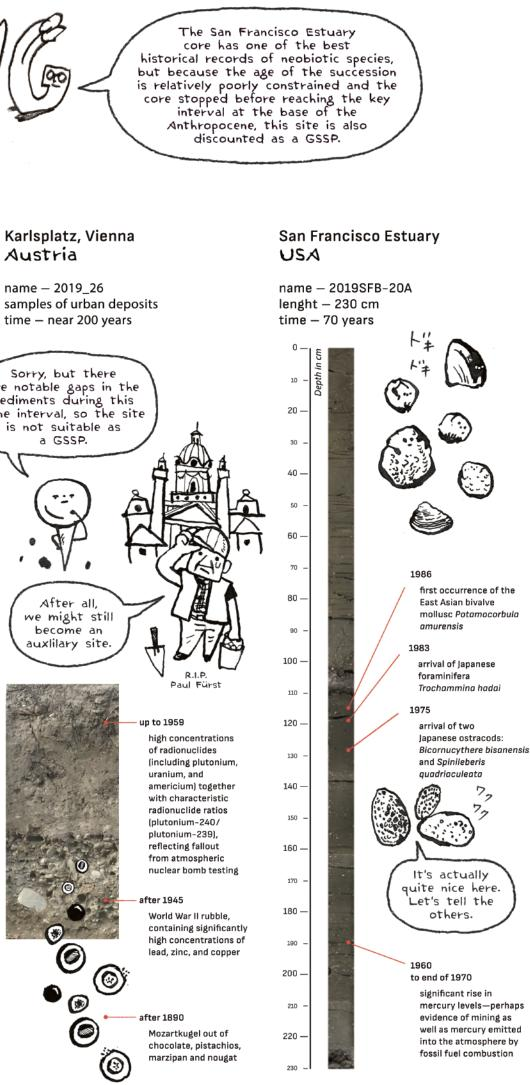
#### 1950 increase of barium


in seawater, peaking in the 1980s, which may come from the discarded drilling mud (barite) used in ocean oil drilling

1800 decrease in carbon isotope ratios due to fossil fuel combustion accelerating in the twentieth century with the burning of oil












But then, March 5th 2024



WHATZI

Actually, I'm not surprised! The Anthropocene is deeply uncomfortable to many. It's very brief - so far. It includes smelly landfill sites as strata to foul up a geological time scale that is sacrosanct to many geologists.

And it raises the specter that the calm abstractions of geological time have come up against the tough predi-caments we face in the present and future.

It is hard to accept that we as a society have gained so much power to change the Earth and have thought so little about how to use it.

> Scientific knowledge can transform our perspectives think of heliocentrism and evolution.

#### I can't believe we're back in the HOLOCENEL

We will continue our work outside the ICS. The formalization of the Anthropocene as a geological age may be on hold for the time being, but the Anthropocene concept has lost none of its explosive power.

1.


Recognizing our role in driving the Earth towards a new future is a necessary first step to engage with the planetary changes we have set in train.\*



## IMPRINT



Guess I'm



#### Cite this work as:

Hamann, Alexandra; Leinfelder, Reinhold; Shimizu, Maki (2024 (2nd ed.): Taming Time. A Golden Spike for the Anthropocene.-Refubium Open Access-Server, Freie Universität Berlin, http://dx.doi.org/10.17169/refubium-40617.2

Webpage of the Anthropocene Working Group (AWG) of the International Commission on Stratigraphy (ICS) until March 2024, now available as "Legacy site": <u>http://quaternary.stratigraphy.org/working-groups/anthropocene/</u> The new website of the AWG will be http://anthropocene-working-group.org/ (under construction).

#### Reinhold Leinfelder

Freie Universität Berlin, member of the Anthropocene Working Group (based on course lectures on Earth History, Reefs and the Anthropocene and on the scientific work of the Anthropocene Working Group)

Alexandra Hamann (mintwissen.com)

Maki Shimizu (makishimizu.com)

Inês Gomes Ferreira

Yoko Hamann

Freie Universität Berlin

© Hamann, Leinfelder, Shimizu, 2023, 2024

CC BY-NC-ND

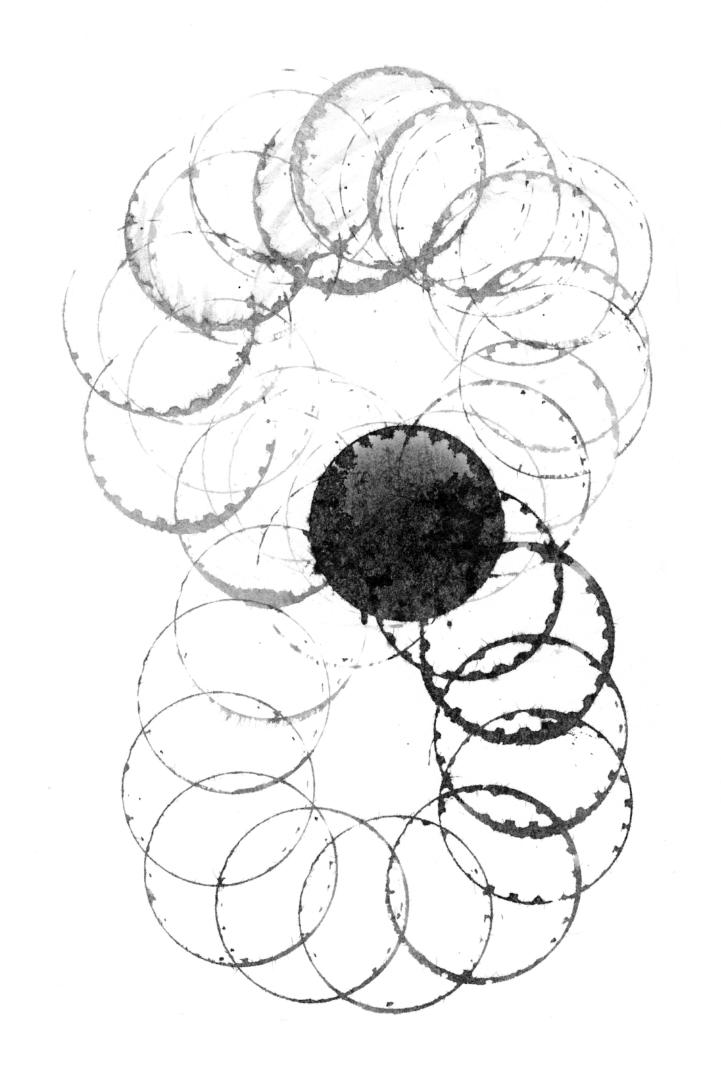
Marcia Bjornerud (author of the wonderful book "Timefulness: How Thinking Like a Geologist Can Help Save the World")

Simon Turner (member of the AWG)

Colin Waters (member of the AWG)

Mark Williams (member of the AWG)

Jan Zalasiewicz (member of the AWG)



# EPILOGUE





# Notes

We are aware of the fact that this science graphic novel uses a lot of scientific terms. We are also sure that our readership has a good digital literacy. Therefore we just list some notes, directly referring to note numbers in the novel. You will not find a full glossary, because term definitions can be easily found in the web. The following notes can also be a stimulus for further personal research. To dive deeper into the subject, you will find a list of basic scientific literature, lar-

gely (but not only) publications of the Anthropocene Working Group, most of which are open access and/or deposited in researchgate.net.

If that still doesn't satisfy, you can get in touch on our blog <u>https://taming-time.</u> <u>blogspot.com</u>. We look forward to your comments or questions.

## (1) time

In physics, time is one of the fundamental quantities. It runs steadily and inexorably in one direction, from the past into the future. The theory of relativity ties time closely to space to form a "spacetime" that spans our universe in four equal dimensions, three spatial dimensions and time. Since time is coupled to space, it does not run at same speed, but relatively. (adapted from Weltmaschine, 7.8.2023: https://www.weltmaschine.de/physik/fundamentale\_fragen/zeit).

In philosophy, time describes a span between two events or the sequence of changes. It is characterised by change (therefore Plato defines it as a "moving image of eternity") and irrevocability (one cannot go back to the past, except in fiction, or in historical reconstructions, including Earth history). (adapted from https://www. philomag.de/lexikon/zeit)

### (2) Nicolaus Steno

Nicolaus Steno (1638 – 1686) was a Danish physician, anatomist and naturalist, and later a Catholic priest and bishop. In 1988 he was beatified by Pope John Paul II. With one of his writings Steno laid the foundations of modern geology. However, the work was explosive, because it challenged the previous biblical view of the Earth. for details see e.g. Deutschlandfunk Archiv, 7.8.2023: https://www.deutschlandfunk.de/ vor-350-jahren-druckerlaubnis-fuer-stenos-geologisches-100.html)

### (3) William Smith

William Smith (1769 – 1839) was an English geologist, credited with creating the first detailed, nationwide geological map. His colourful and sophisticated map was based on his astute observation that rock layers (strata) could be identified by the fossils they contain. He noticed that the layers always seemed to appear in the same order and realised it was possible to predict where specific types of rock could be found across the country. Smith's map and ideas paved the way for a better understanding of geological time and laid the founding principles for geological surveys worldwide. His concept of using fossils to identify rocks is still very important today. (Natural History Museum London, https://www.nhm.ac.uk/discover/first-geological-map-of-britain.html)

#### (4) Arthur Holmes

Arthur Holmes (1890 – 1965) was an English geologist who made two important contributions to the development of geological ideas: the use of radioactive isotopes for dating minerals and the suggestion that convection currents in the mantle play an important role in continental drift. He held the chair of geology at Edinburgh University from 1943 until 1956. (Geological Society of Glasgow, 7.8.2023: https://geologyglasgow.org.uk/arthur-holmes)

#### (5) Clair Cameron Patterson

Clair Cameron Patterson (1922 – 1995) was an American geochemist whose pioneering work stretched across an unusual number of sub-disciplines, including archeology, meteorology, oceanography, and environmental science. He is best known for his determination of the age of the Earth. That was possible only after he had spent some five years establishing methods for the separation and isotopic analysis of lead at microgram and sub-microgram levels. His techniques opened a new field in lead isotope geochemistry for terrestrial as well as for planetary studies. Whereas terrestrial lead isotope data had been based entirely on galena ore samples, isotopes could finally be measured on ordinary igneous rocks and sediments, greatly expanding the utility of the technique. (Clair Cameron Patterson, Biographical Memoir, Copyright 1998 National Academies Press Washington D.C.)

#### (6) GSSP

Global Boundary Stratotype Sections and Points (GSSPs) are reference points on stratigraphic sections of sedimentary rocks which define the lower boundaries of stages on the International Chronostratigraphic Chart. The Chart is issued by the International Commission on Stratigraphy ICS, the largest body of the International Union of Geological Sciences (sometimes also ironically called "the United Nations of the Geologists). Since 1977, the ICS has maintained the international GSSP register. (for more see webpage of ICS: https://stratigraphy.org/gssps/).

The official guidelines of ICS specify that, to formalize a geological time period in the Earth's history, a geological reference site must first be identified, described, and internationally agreed upon. These GSSPs are physically marked with a "Golden Spike" (see note 7) and have to be permanently accessible to researchers, either in the field or if defined in drillcores, in special scientific collections. This is similar to the official process that takes place for defining new types of organisms in the field of biology. Here, a reference specimen of an organism – a ho-

lotype – is permanently preserved in a scientific collection and made available for all scientists. It is often stored together with its paratypes in order to demonstrate the variety of a species. In geology, this reference example is the GSSP. (Chronicle of a Catastrophe Foretold, FU Berlin, 14.8.23: https://www.fu-berlin.de/en/featured-stories/campus/2023/anthropocene-crawford-lake/index.html)

## (7) Golden Spike

The term "Golden Spike" was borrowed from a specific chapter in railway history, namely the completion of the first transcontinental railroad across the United States. It was decided to complete the last link in the transcontinental railroad with a spike made of gold. After such a difficult construction process, the spike was a celebration of the railroad's completion. The Golden Spike National Historic Park commemorates this event. In geology, the lower boundaries of all ages defined with a GSSP are also marked with a Golden Spike. If the section site allows, a Golden Spike may be even harmon

In geology, the lower boundaries of all ages defined with a GSSP are also marked with a Golden Spike. If the section site allows, a Golden Spike may be even hammered in the outcrop or – if the GSSP-Section is based on a drill core, is marked there with a small nail (see stratigraphy.org for more)

(8) Chronostratigraphic chart of ICS The chronostratigraphic chart is a table in which all geologically determined time-units of the Earth history are drawn, from the formation of the Earth about 4.5 billion years ago until today. This is important for all geologist, be them in China, Brasil, Germany or wherever, to understand the same of e.g. the Toarcian or the Anthropocene. If not, no exact interpretation of geological and biological processes having run at these time episodes would be possible. See also note on GSSP (6) The Chronostratigraphic Chart always shows two terms for each column, such as System/Period, Series/Epoch, Stage/Age. The first term relates to the sediment succession, the second term to the time interval. The Chronostratigraphic Chart is issued by the ICS (International Commission on Stratigraphy) which is part of the IUGS (International Union of Geological Sciences). The ICS is the only body concerned with stratigraphy on a global scale for the whole geological column. Its most important major objective is the establishment of a standard, globally-applicable stratigraphical scale, which it seeks to achieve through the co-ordinated contributions of a network of Subcommissions and Working Groups with a specific, limited mandate. (see stratigraphy.org for more)

#### (9) 2-valent iron, 3-valent iron

Chemical elements can give away electrons or take additional ones to achieve a full set of electrons (mostly 8) in their outer orbital electron shell to be in a more stable condition. Iron likes to give away electrons, hence is an electron donor. A 2-valent iron atom donated two electrons, a 3-valent iron three electrons. These electrons are used by other elements or compounds which are in need of additional electrons to fill up their outer orbital electron shell, such as oxygen or sulfur which are electron acceptors. Oxygen has a negative valency of 2, and is therefore very keen to receive 2 electrons to be more stable (which is also expressed as its high oxidation potential). The mineral  $Fe_2O_3$  has iron in its positive 3-valent form and oxygen in its preferred, hence negative 2-valent form ( $2Fe^{3+}+3O^{2-}$ ). Owing to its red colour it is called hematite ("blood stone") when found as a natural mineral. FeO ( $Fe^{2+}+O^{2-}$ ) contains 2-valent iron and is not very stable, since its iron would prefer to donate another electron.

Rust is a corrosion product of iron caused by oxygen and water, and consists of a mixture of iron oxides and iron hydroxides with 2 and 3-valent iron.

#### (10) calcifying organisms

Biogenic calcification, the formation of calcium carbonate by living organisms, is performed by a wide range of marine invertebrate taxa, normally as an outer layer (an exoskeleton). Echinoderms (e.g. sea urchins, starfish, feather stars), squids, some sponges, and especially vertebrates have endoskeletons. The shells and skeletons produced by calcifying organisms do not only have vital functions for the physiology and ecology of their producers (such as stabilisation, protection, facilitating upwards growth), they also play a key role in biogeochemical cycling, e.g. as ballast for sinking particulate matter in calcareous plankton, transporting carbon and alkalinity to depth via the biological pump, or as an enormous carbon deposits within biogenic limestones produced by coral reefs and other organisms, such as lagoonal calcifying green algae, oysters etc.. (adapted from Geomar, 7.8.2023: https:// www.geomar.de/en/research/fb2/fb2-bi/research-topics/biogenic-calcification)

#### (11) producer-consumer-interaction

Relationship between producers and consumers: a producer is an organism, such as a plant, that can harness the sun's energy to produce food through the chemical reaction known as photosynthesis. A consumer is one that consumes, or eats, this food. Several levels of consumers can be differentiated, especially primary (herbivores), secondary (herbivores, omnivores, carnivores), tertiary (omnivores, carnivores), and quaternary consumers (carnivores, incl. top predators), with secondary consumers eating up primary ones, etc. Of particular importance are also detritivores and decomposers. Detritivores, such as earth worms, wood lice or sea cucumbers ingest and digest dead organic matter whereas decomposers, such as funghi or certain bacteria directly absorb nutrients from organic substrates through external chemical and biological processes. Detritivores and especially decomposers are the key to the circular natural metabolism of the biosphere, with the energy for that being delivered by the sun and stored by the primary producers

#### (12) ecosystem

An ecosystem is a geographic area where plants, animals, and other organisms, as well as weather and landscapes, work together to form a bubble of life. (National Geographic Education, 7.8.2023: https://education.nationalgeographic.org/resource/ecosystem/)

#### (13) biosphere

The biosphere is the part of the Earth inhabited by living organisms, extending from deep root systems of trees to the life in ocean trenches, to coral reefs, rain forests and high mountain tops. It is closely interlocked and in constant interaction with other spheres of the Earth system such as the hydrosphere (water), the air (atmosphere), the soils (pedosphere) and also the Earth's crust (upper part of the lithosphere). Also see note 11, 12, 14

#### (14) biomass

Biomass quantifies the mass of living biological organisms in a given area or ecosystem at a given time. It is generally expressed as weight (g, kg, t etc), but it is important to see which biomass category is used: Living biomass is similar to wet biomass and includes the water content of organism or organic parts. Dry biomass is without water, and is more suited to compare different groups of organisms, since depending on type, their water content is quite different. If plants and animals are compared, the carbon based biomass may be used (sometimes also referred to as energetic biomass ). C-biomass not only is suited for biomass comparisons between different groups of organisms, but since it does not take the rapidly degradable parts of the living organisms into account, it also is helpful in directly comparing the productivity of the biosphere and the technosphere (see 15), because the carbon content of living matter is the part that is conservable in Earth history, e.g. forming

#### coal, crude oil or natural gas.

Please note that biomass assessments use different methods, with slightly different results.

#### (15) technosphere

The technosphere includes the totality of human-produced technological infrastructures: machines, factories, computers, appliances, buildings, mobility and communication etc., as well of materials having to be used or removed for that. The term was introduced into General Systems Theory in the late 1960s by Canadian control engineer John H. Milsum (1925-2008). Milsum argued that the technosphere is distinct from other spheres of the Earth system, including the social sphere formed by all humans. (University of Vienna, 7.8.2023: https://anthropocene. univie.ac.at/resources/technosphere/), Later, geoscientist Peter Haff (Member of the AWG) saw technology as a geological phenomenon (Haff 2013). He also extended the definition of the technosphere by encompassing all the physical properties of a human-technological system that takes on a role equivalent to the biosphere or hydrosphere, hence including anthropogenically altered soils, sea-floors, and new plant or animal breeds . According to the AWG (Zalasiewicz et al. 2017, doi:10.1177/2053019616677743), the present weight of the technosphere is about 30 Teratons (which is a 3 with 13 zeros), from which today only 1,1 Teratons (1 Tt) is in use, the rest is in the environments. Wet (living) biomass of all organisms only amounts to 2,3 Tt (calculated as dry biomass would be 1,1 Tt, calculated as C-based biomass would be 0,5 Tt) (see Leinfelder 2022, also for other literature).

#### (16) Paul Crutzen

Paul Crutzen (1933 - 2021) was a Dutch meteorologist and atmospheric scientist. He was Director at the Max Planck Institute for Chemistry in Mainz, Germany, from 1980 to 2000 and received the Nobel Prize in Chemistry in 1995 for his research on the ozone hole. (Wikipedia, 8/7/2023)

Paul Crutzen coined the term "Anthropocene": he intended it to describe the current era in which humans have become one of the most important factors in atmospheric, biological and geological processes on Earth, permanently reshaping the evolution of the planet. He was a member of the AWG until his death. Paul Crutzen himself said of the scientific and social debate that followed his proposal for the term Anthropocene: "I see the debate as an opportunity to come to a much-needed ecological reorientation." (Max-Planck-Gesellschaft, 7.8.2023: https://www.mpg.de/ trauer-um-paul-crutzen)

#### (17) SQS

The Subcommission on Quaternary Stratigraphy (SQS) is a constituent body of the International Commission on Stratigraphy (ICS), dealing with the definition of the chronostratigraphic units of the Quaternary, which so far includes the epochs of the Pleistocene (the last glacials and interglacials ) and the Holocene (postglacial), and which might now be followed by the Anthropocene. (See also note 8 on ICS)

#### (18) AWG

The Anthropocene Working Group is an interdisciplinary expert research group for investigation of the Anthropocene proposal. It was established in 2009 by the Subcommission on Quaternary Stratigraphy (SQS). Its major task is to advise the SQS/ ICS as to the geological reality of a supposed Anthropocene and how to best define it following the standard rules of ICS (https://www.anthropocene-curriculum.org/ contributors/anthropocene-working-group, see also http://quaternary.stratigraphy. org/working-groups/anthropocene/)

#### (19) The great acceleration

The Great Acceleration is a term used to describe the rapid and widespread increase in human activity and its impact on Earth's natural systems, which began around the mid-20th century. The Great Acceleration encompasses various social, economic, and environmental changes that have occurred on a global scale since the 1950s. (https://globaia.org/acceleration)

#### (20) stratigraphic marker

Stratigraphic markers are stratigraphically relevant "geosignals" such as stratigraphically significant fossils and other sediments with special characteristics of sediment succession that can be related to synchronous events, hence allowing "event stratigraphy". They include seasonal sediment layers, e.g. in lakes, black shale layers (caused by deoxygenation collapse), storm layers (turbidites) and gravity flows (turbidites, often caused by major earthquakes, and ash layers from volcanic eruptions. Other markers can be provided by geochemical signals such as the Iridium layer caused by the asteroid impact at the Cretacous–Paleogene boundary, or the radio-active fallout from atomic bomb testing in the Anthropocene. As to the Anthropocene, many other geosignals, such as the great array of "technofossils" (e.g. plastic, concrete, brick fragments, industrial spheroidal carbonate particles), geochemical signatures from agricultural and other products, but also occurrences of neobiota (see note 21) etc., add to the markers.

# Literature

Other proxies such as paleomagnetism signals, sequence stratigraphy (identifying characteristic, time-correlatable sequences of sea level change) etc. can be used as well.

Stratigraphic markers normally only allow the identification of "relative" age. Only in certain cases they are datable with absolute ages, mostly using decay process characteristics of unstable isotopes.

Clear markers not only facilitate the chronostratigraphic correlation but also permit the geological mapping.

In order to ensure its acceptance and use in the Earth sciences, a boundary stratotype should contain as many specific marker horizons or other attributes as possible favorable for long-distance correlation.

#### (21) neobiota

Neobiota are animal or plant species that have been carried from their area of origin to other areas by intentional or unintentional human influence and do not naturally occur there. They are sometimes also called "invasive species".

Human trade and transport play an important role in the introduction of neobiota. The discovery of the Americas in 1492 and the transcontinental trade that intensified enormously with it, was set as the "cut-off date" for the introduction of neobiota (neozoa: "new animals") and neophyta "new plants".

### (22) Dead Zones

Dead zones are low-oxygen, hypoxic or anoxic, areas in the world's oceans and lakes. Because most organisms need oxygen to live, few organisms can survive in hypoxic and anoxic conditions. Dead Zones can be seasonal, with summer heat stopping turnover of deeper waters, but also permanent (e.g. at the bottom of the Black Sea). Climate change towards warmer temperatures and overnutrification also leads to eutrophication and accelerates the spreading and persistency of Dead Zones both in the seas and in terrestrial lakes.

- University Press
- Weltmaschine: <a href="https://www.weltmaschine.de">https://www.weltmaschine.de</a> (german)
- Chicago Press
- Steven Stanley (2014), Earth System History, W.H.Freeman & Co Ltd
- via OpenGeology, https://geo.libretexts.org Chronostratigraphic Chart: <u>https://stratigraphy.org/chart</u>

• Leinfelder, R. (2020), Das Anthropozän – mit offenem Blick in die Zukunft der Bildung. In: Sippl, C., Rauscher, E. & Scheuch, M. (Hrsg.), Das Anthropozän lernen und lehren, S. 17-65, Innsbruck, Wien (Studien-Verlag). (Reihe: Pädagogik für Niederösterreich Band 9, ISBN 978-3-7065-5598-2). https://doi.org/10.53349/ oa.2022.a2.130

#### Neolithic, industrialization, technosphere, energy, biomass

• Ellis, E.C. & Ramankutty, N. (2008). Putting people in the map: anthropogenic biomes of the world. Frontiers

in Ecology and the Environment, 6, 439–447

• Syvitski, J., Waters, C.N., Day, J., Milliman, J.D., Summerhayes, C., Steffen, W., Zalasiewicz, J., Cearreta, A., Galuszka, A., Hajdas, I., Head, M.J., Leinfelder, R., McNeill, J.R., Poirier, C., Rose, N., Shotyk, W., Wagreich, M. & Williams, M. (2020), Extraordinary human energy consumption and resultant geological impacts beginning around 1950 CE initiated the proposed Anthropocene Epoch. Communications Earth & Environment, 1 (32), https://doi.org/10.1038/s43247-020-00029-y

· John L. Brooke (2014), Climate Change and the Course of Global History. A Rough Journey, Cambridge University Press

· Leinfelder, R. (2022), Auch Maschinen haben Hunger - Biosphäre als Modell für die Technosphäre im Anthropozän.- In: Sippl, C. & Rauscher, E. (Hrsg.), Kulturelle Nachhaltigkeit lernen und lehren. Reihe: Pädagogik für Niederösterreich, Band 11, S 489-521. Innsbruck, Wien (StudienVerlag). https://doi.org/10.53349/ oa.2022.a2.110

• Bar-On, Y.M., Phillips, R., Milo, R. (2018). The biomass distribution on Earth. Proceedings of the National Academy of Sciences, 115 (25), 6506–6511, doi: 10.1073/pnas.1711842115 · Greenspoon, L., Krieger, E., Sender, R., Rosenberg, Y., Bar-On, Y.M., Moran, U., Antman, T., Meiri, S., Roll, U., Noor, E. and Milo, R. (2023), The global biomass of wild mammals. PNAS, 120/10, https://doi.org/10.1073/ pnas.2204892120

· Zalasiewicz, J., Williams, M., Waters, C.N., Barnosky, A.D., Palmesino, J., Rönnskog, A.S., Edgeworth, M., Neil, C., Cearreta, A., Crutzen, E., Fairchild, I.J., Grinevald, J., Haff, P., Ivar do Sul, J.A., Jeandel, C., Leinfelder, R., McNeill, J.R., Odada, E., Oreskes, N., Price, S.J., Revkin, A., Steffen, W., Summerhayes, C., Vidas, D., Wing, S. & Wolfe, A.P. (2017). Scale and diversity of the physical technosphere: A geological perspective. The Anthropocene Review, 4 (1), 9-22 doi:10.1177/2053019616677743

• Leinfelder, R. (2021). The human made mass – Der Anthropozäniker, 9 pp, Refubium, Freie Universität Berlin, https://refubium.fu-berlin.de/handle/fub188/32375

#### Time, time chart, historty of geology, stratigraphie, Earth history, Earth system changer

• Marcia Bjornerud (2018), Timefulness: How Thinking Like a Geologist Can Help Save the World, Princeton

· Michael Leddra (2010), Time matters: Geology's Legacy to Scientific Thought, John Wiley & Sons Martin Rudwick (2014) Earth's Deep History: How It Was Discovered and Why It Matters, University of

· Johnson, C., Affolter, M.D., Inkenbrandt, P. & Mosher, C., Absolute Dating, Salt Lake Community College

#### Paul Crutzen, Anthropocene

- Crutzen, P.J. & Stoermer, E.F. (2000). The "Anthropocene". Global Change Newsletter, 41, 17–18.
- Crutzen, P.J. (2002). Geology of mankind. Nature, 415, 23.

#### Anthropocene (AWG)

• Adeney Thomas, L., Williams, M. & Zalasiewicz, J. (2020), The Anthropocene: A Multidisciplinary Approach. 288pp, Wiley.

• Waters, C.N., Zalasiewicz, J., Summerhayes, C., Barnosky, A.D., Poirier, C., Galuszka, A., Cearreta, A., Edgeworth, M., Ellis, E.C., Ellis, M., Jeandel, C., Leinfelder, R., McNeill, J.R., Richter, D. de B., Steffen, W., Svvitski, I., Vidas, D., Wagreich, M., Williams, M., Zhisheng, A., Grinevald, J., Odada, E., Oreskes, N. & Wolfe, A.P. (2016). The Anthropocene is functionally and stratigraphically distinct from the Holocene. Science, 351 (6269), https://doi.org/10.1126/science.aad2622

• Williams, M., Zalasiewicz, J., Waters, C.N., Edgeworth, M., Bennett, C., Barnosky, A.D., Ellis, E.C., Ellis, M.A., Cearreta, A., Haff, P.K., Ivar do Sul, J.A., Leinfelder, R., McNeill, J.R., Odada, E., Oreskes, N., Revkin, A., Richter, D. d., Steffen, W., Summerhayes, C., Syvitski, J.P., Vidas, D., Wagreich, M., Wing, S.L., Wolfe, A.P. & Zhisheng, A. (2016). The Anthropocene: a conspicuous stratiaraphical signal of anthropogenic changes in production and consumption across the biosphere. Earth's Future, 4, 34–53, https://doi.org/10.1002/2015EF000339

 Williams, M., Zalasiewicz, J., Waters, C., Himson, S., Summerhayes, C., Barnosky, A., Leinfelder, R. (2018). The palaeontological record of the Anthropocene. Geology Today, 34 (5), 188–193, https://doi.org/10.1111/ gto.12246

• Zalasiewicz, J., Waters, C., Williams, M. & Summerhayes, C. (eds.) (2019a). The Anthropocene as a Geological Time Unit. A Guide to the Scientific Evidence and Current Debate. Cambridge: Cambridge UP.

· Zalasiewicz, J., Waters, C.N., Ellis, E.C., Head, M.J., Vidas, D., Steffen, W., Adeney Thomas, J., Horn, E., Summerhayes, C.P., Leinfelder, R., McNeill, J. R., Gałuszka, A., Williams, M., Barnosky, A.D., Richter, D. deB., Gibbard, P.L., Syvitski, J., Jeandel, C., Cearreta, A., Cundy, A.B., Fairchild, I.J., Rose, N.L., Ivar do Sul, J.A., Shotyk, W., Turner, S., Wagreich, M. & Zinke, J. (2021). The Anthropocene: comparing its meaning in geology (chronostratigraphy) with conceptual approaches arising in other disciplines. Earth's future, EFT2777, https://doi. org/10.1029/2020EF001896

· Jan Zalasiewicz, Colin Waters, Mark Williams, Colin Summerhayes, (eds)(2019). The Anthropocene as a Geological Time Unit. A Guide to the Scientific Evidence and Current Debate, 382 pp. Cambridge (Cambridge University Press)

AWG-Working Group: <a href="http://quaternary.stratigraphy.org/working-groups/anthropocene/">http://quaternary.stratigraphy.org/working-groups/anthropocene/</a>

• Steffen, W., Broadgate, W., Deutsch, L., Gaffney, O., Ludwig, C. (April 2015), The trajecto-

ry of the Anthropocene: The Great Acceleration. The Anthropocene Review. 2 (1): 81-98. https://doi. org/10.1177/2053019614564785

• Steffen, W., Leinfelder, R., Zalasiewicz, J., Waters, C.N., Williams, M., Summerhayes, C., Barnosky, A.D., Cearreta, A., Crutzen, P., Edgeworth, M., Ellis, E.C., Fairchild, I.J., Galuszka, A., Grinevald, J., Haywood, A., Sul, J.I.d., leandel, C., McNeill, I.R., Odada, E., Oreskes, N., Revkin, A., Richter, D.d.B., Svvitski, I., Vidas, D., Wagreich, M., Wing, S.L., Wolfe, A.P. & Schellnhuber, H.J. (2016). Stratigraphic and Earth System Approaches to Defining the Anthropocene. Earth's Future, 4 (8), 324–345, https://doi.org/10.1002/2016EF000379

 Head, M.J., Steffen, W., Fagerlind, D., Waters, C.N., Poirier, C., Syvitski, J., Zalasiewicz, J., Barnosky, A.D., Cearreta, A., Jeandel, C., Leinfelder, R., McNeill, J.R., Rose, N.L., Summerhayes, C., Wagreich, M., Zinke, J. (2022), The Great Acceleration is real and provides a quantitative basis for the proposed Anthropocene Series/Epoch. Episodes 2022; 45(4): 359-376, https://doi.org/10.18814/epiiugs/2021/021031

• Waters, C.N., Zalasiewicz, J., Summerhayes, C., Fairchild, I.J., Rose, N.L., Loader, N.J., Shotyk, W., Cearreta, A., Head, M.J., Syvitski, J.M.P., Williams, M., Barnosky, A.D., Zhisheng, A., Leinfelder, R., Jeandel, C., Galuszka, A., Ivar do Sul, J.A., Gradstein, F. Steffen, W., McNeill, J.R., Wing, S., Poirier, C. & Edgeworth, M. (2018). Global Boundary Stratotype Section and Point (GSSP) for the Anthropocene Series: Where and how to look for

potential candidates. Earth Science Reviews, 178, 379–429, https://doi.org/10.1016/j.earscirev.2017.12.016 • Waters, C.N., Turner, S.D., Zalasiewicz, J., Head, M.J. (eds) (2023), Special Issue: Global boundary Stratotype Section and Point for the Anthropocene series. The Anthropocene Review. Volume 10 Issue 1, April 2023

#### Proposal

• Waters, C.N. & entire Anthropocene Working Group (2023/2024). Proposals by the Anthropocene Working Group, Submitted to the ICS Subcommission on Quaternary Stratigraphy on October 31st, 2023, published 15.03.2004 on open access server Earth ArXiv (California Digital Library): a. Executive Summary: The Anthropocene Epoch and Crawfordian Age, 15 pp., https://eartharxiv.org/repository/view/6853/

b. Part 1:Anthropocene Series/Epoch: stratigraphic context and justification of rank. The Anthropocene Epoch and Crawfordian Age, 102pp, https://eartharxiv.org/repository/view/6954/ c. Part 2: Descriptions of the proposed Crawford Lake GSSP and supporting SABSs. The Anthropocene Epoch and Crawfordian Age, 80 pp., https://eartharxiv.org/repository/view/6963/

• Summerhayes, C.P., Zalasiewicz, J., Head, M., Barnosky, A., Cearreta, A., Fialkowicz-Koziel, B, Grinevald, J., Leinfelder, R., McCarthy, F.M.G., McNeill, J.R., Saito, YI, Syvitski, J., Wagreich, M., Waters, C.N., Williams, M., Zinke, J. (2024): The duration of the Anthropocene epoch. A synthesis.-Pre-review preprint, Available at SSRN: https://papers.ssrn.com/sol3/papers.cfm?abstract\_id=4788354 (posted9 April 2024) • Williams, M., Zalasiewicz, J., Barnosky, A.D., Leinfelder, R., Head, M.J., Waters, C.N., McCarthy, F.M.G., Cearreta, A., Aldridge, D.C., McGann, M., Hamilton, P.B., Summerhayes, C.P., Syvitski, J., Zinke, J., Cundy, A.B., Fialkiewicz-Koziel, B., McNeill, J.R., Kuwae, M., Rose, N.L., Turner, S.D., Saito, Y., Wagreich, M., Stegner, M.A., Yasuhara, M., Han, Y. Wrisdale, A., R Holmes, R., Berrio, J.C.(2024): Palaeontological signatures of the Anthropocene are distinct from those of previous epochs.- Earth Science Reviews. Preprint: https://www.sciencedirect. com/science/article/abs/pii/S0012825224001715 • Leinfelder, R., Adeney Thomas, J., Vidas, D., Williams M., & Zalasiewicz. J. (2024, in press): Geoethics and the Anthropocene: Five Perspectives. In: Silvia Peppoloni & Giuseppe Di Capua(eds): Geoethics for the Future: Facing Global Challenges. (Elsevier, ISBN: 9780443156540)

#### IUGS/ICS refusal of the AWG Proposal

#### Selection of media articles and other statements

• 5 March 2024: The New York Times, Are We in the 'Anthropocene,' the Human Age? Nope, Scientists Say. https://www.nytimes.com/2024/03/05/climate/anthropocene-epoch-vote-rejected.html

• 6 March 2024: Austria Presse Agentur & German Press Agency (APA/DPA), Rückschlag für "Anthropozän" als neues Erdzeitalter. https://science.apa.at/power-search/4568049296671746975

• 8 March 2024: El Pais – English, The Anthropocene war: The controversial vote that decided not to change the planet's geological epoch. https://english.elpais.com/science-tech/2024-03-08/the-anthropocene-war-the-controversial-vote-that-decided-not-to-change-the-planets-geological-epoch.html

• 19 March 2024: Riffreporter, Nach Beschwerden über Unregelmäßigkeiten: Anthropozän-Vorstoß endgültig gescheitert, https://www.riffreporter.de/de/artikel/streit-um-das-anthropozen-fuhrende-stratigra-

phen-lehnen-neue-erdepoche-endgultig-ab

• 21 March 2024: Joint statement by the IUGS and ICS on the vote by the ICS Subcommission on Quaternary Stratigraphy. https://stratigraphy.org/news/152

• 22 March 2024: The Guardian: Geologists reject declaration of Anthropocene epoch, https://www.theguardian.com/science/2024/mar/22/geologists-reject-declaration-of-anthropocene-epoch

• 30 Apr. 2024: Mark Maslin, Matthew Edgeworth, Erle C. Ellis, Philip L. Gibbard, Why it was right to reject the Anthropocene as a geological epoch, Nature, Correspondence, https://www.nature.com/articles/d41586-

024-01268-1

• 30 Apr 2024: Christian Schwägerl, Der Kampf um das Anthropozän: Was steht auf dem Spiel? Te.Ma. – Pla-

#### netare Gesundheit.- https://doi.org/10.57964/6rsz-9m53

#### Selection of Rebuttals by AWG

• 12 March 2024, The Conversation, What the Anthropocene's critics overlook – and why it really should be a new geological epoch Turner, S., Waters, C.N., Zalasiewicz, J., Head, M.J.). <u>https://theconversation.</u> <u>com/what-the-anthropocenes-critics-overlook-and-why-it-really-should-be-a-new-geological-</u> epoch-225493

• 2 April 2024, Yale Environment 360 , Despite Official Vote, the Evidence of the Anthropocene Is Clear (Anthony Barnowski (AWG) und Mary Ellen Hannibal). <u>https://e360.yale.edu/features/anthropocene-denied</u>

• 18 April 2024: Smithsonian Magazine, What Myths About the Anthropocene Get Wrong (Zalasiewicz, J., Wing, S. & The Anthropocene Working Group). <u>smithsonianmag.com/smithsonian-institution/what-myths-about-the-anthropocene-get-wrong-180984181/</u>

• 8 May 2024: New Scientist, Why criticisms of the proposed Anthropocene epoch miss the point (Zalasiewicz J. & members of The Anthropocene Working). <u>newscientist.com/article/mg26234900-100-why-criticisms-of-the-proposed-anthropocene-epoch-miss-the-point/</u>

• 24 May 2024: Campus Leben, das Online-Magazin der Freien Universität Berlin: Hat das Anthropozän noch eine Chance? Geologie-Professor Reinhold Leinfelder im Gespräch über das Ausrufen eines neuen Erdzeitalters. <u>https://www.fu-berlin.de/campusleben/forschen/2024/240524-leinfelder-anthropozaen/index.html</u>

• Also see various blogpost articles in Der Anthropozäniker (Spektrum.de/Scilogs) by Reinhold Leinfelder on the case (partially with English versions) from 6 March onwards (also for additional media articles and other AWG statements): <u>https://scilogs.spektrum.de/der-anthropozaeniker/</u>

#### Epilogue

• Leinfelder, R. (2023). *Die Zukunft als Skalen- und Perspektivenproblem – Tiefenzeit-Einsichten, Szenarien und Partizipation als Grundlage für Futures Literacy.* In: Sippl, C., Brandhofer, G. & Rauscher, E. (eds.), Futures Literacy – Zukunft lernen und lehren. Pädagogik für Niederösterreich, Bd. 13, 35–60. Innsbruck, Innsbruck, Vienna (StudienVerlag), <u>https://doi.org/10.53349/oa.2022.a2.170</u> (for volume)

#### some more graphic novels on the Anthropocene

• Hamann A., Leinfelder R., Trischler H., Wagenbreth H. (2014), *Anthropocene Milestones: Illustrating the Path to the Age of Humans* (engl. version see <u>https://www.carsoncenter.uni-muenchen.de</u>).

German version: Anthropozän – 30 Meilensteine auf dem Weg in ein neues Erdzeitalter, Eine Comic-Anthologie, Deutsches Museum, 2014, ISBN 978-3-940396-45-7

• Hamann A., Zea-Schmidt C., Leinfelder R. (2013), *The Great Transformation. Climate – Can we beat the heat?*, German Advisory Council on Global Change WBGU, download pdf: <u>https://www.wbgu.de</u> German version: *Die Große Transformation. Klima – Kriegen wir die Kurve?*, Jacoby & Stuart, 2013, see also www.die-grosse-transformation.de

• Leinfelder,R., HamannA., Kirstein J., Schleunitz M. (2016), *Eating Anthropocene. Curd Rice, Bienenstich and a Pinch of Phosphorus – Around the World in Ten Dishes*, Springer-Verlag Berlin/Heidelberg, 2016, ISBN 978-3-662-50402-4 (<u>http://anthropocene-kitchen.com</u>)

German version: Die Anthropozän-Küche: Matooke, Bienenstich und eine Prise Phosphor – in zehn Speisen um die Welt, Springer-Verlag Berlin/Heidelberg, 2016, ISBN 978-3-662-49871-2

• Laibl, M., Jegelka,C. & Leinfelder, R. (2022), *WErde wieder wunderbar. 9 Wünsche fürs Anthropozän. Ein Mutmachbuch*, 64 S., Edition Nilpferd, G&G-Kinderbuchverlag (Wien). ISBN: 978-3-7074-5272-3 (excerpts: <u>https://www.ph-noe.ac.at</u>)