eTopoi Journal for Ancient Studies

Volume 3 (2014), pp. 1–21

Claudia Gerling

A Multi-Isotopic Approach to the Reconstruction of Prehistoric Mobility and Economic Patterns in the West Eurasian Steppes 3500 to 300 BC

Communicated by Wolfram Schier

Received January 15, 2013 Revised November 19, 2013 Accepted November 25, 2013 Published August 22, 2014

Edited by Gerd Graßhoff and Michael Meyer, Excellence Cluster Topoi, Berlin

eTopoi ISSN 2192-2608 http://journal.topoi.org

Except where otherwise noted, content is licensed under a Creative Commons Attribution 3.0 License: http://creativecommons.org/licenses/by/3.0

Claudia Gerling

A Multi-Isotopic Approach to the Reconstruction of Prehistoric Mobility and Economic Patterns in the West Eurasian Steppes 3500 to 300 BC

Communicated by Wolfram Schier

I would like to thank Elke Kaiser, Ivo Popov and Manfred Woidich of the Research Group A II of the Excellence Cluster TOPOI for fruitful discussions and sample acquisition. I am very grateful to my supervisors Wolfram Schier, Volker Heyd and Alistair Pike for advice, assistance and encouragement. I also thank Hermann Parzinger for his assistance regarding the samples of the Scythian period. A three year PhD grant from the Excellence Cluster TOPOI has provided me with excellent working conditions and facilitated extensive stays abroad. The laboratory work was performed at the Universities of Bristol, Southampton and Oxford. Here, special thanks are owed to Chris Coath, Peter Ditchfield, Tim Elliot, Erika Nitsch and Robert Hedges. Invaluable guidance and advice were offered by Chris Standish, Carolyn Taylor and Hege Usborne. Furthermore, I would like to extend my warm thanks to our collaboration partners from Bulgaria, Hungary,

Furthermore, I would like to extend my warm thanks to our collaboration partners from Bulgaria, Hungary, Kazakhstan, Russia and Ukraine for providing access to the samples and to their reports from the sites and also for providing additional information: Daniela Agre, Stefan Alexandrov (National Archaeological Institute with Museum, Bulgarian Academy of Sciences), Nadezhda Atanassova-Timeva, Borislava Galabova, Yordan Yordanov (Department of Anthropology and Human Anatomy, Institute of Experimental Morphology, Pathology and Anthropology and National Anthropological Museum, Bulgarian Academy of Sciences), Ilia Iliev (Museum of History Yambol), Plamen Karailiev (Archaeological Museum Maritsa-Iztok, Radnevo), Stefan Chohadzhiev (University of Veliko Tarnovo), Eszter Bánffy, Kitti Köhler, Gabriella Kulcsár (Institute of Archaeology, Hungarian Academy of Sciences, Budapest), János Dani (Déri Múzeum, Debrecen), Vajk Szeverényi (Móra Ferenc Múzeum, Szeged), Galiya Bazarbaeva, Zainolla Samashev (Academy of Science in Kazakhstan, Institute of Archaeology, Almaty), Aleksandr Gei (Russian Academy of Sciences), Aleksandr Khokhlov (Samarski State Pedagogical University, Samara), Natalya Shishlina (State Historical Museum Moscow) and her team at the excavation in Remontnoe, Marina Daragan, Aleksandra Kozak, Alla Nikolova, Inna Potekhina, Sergei Polin, Yuri Rassamakin (Institute of Archaeology, National Academy of Science in the Ukraine, Kiev), Dimitrii Teslenko (University Dnepropetrovsk), and Sergei Sanzharov (East Ukrainian Volodymyr Dahl National University Lugansk).

Abstract

The West Eurasian steppes during the Eneolithic, the Early and Middle Bronze and the Iron Age were largely inhabited by communities believed to show an elevated level of spatial mobility, often linked to their subsistence economy. In this doctoral thesis, questions concerning the mobility and migration as well as the diet and economy of these, in some sense mobile communities were approached by applying isotope analyses, particularly ${}^{87}Sr/{}^{86}Sr$, $\delta^{18}O$, $\delta^{15}N$ and $\delta^{13}C$ analyses. Adapting these methods to a study area of extremely large spatial and chronological dimensions and to a proportionally undersized sample set certainly tested the limits of the methods, but it also allowed a wide variety of questions to be answered.

Mobility and Diet; Isotope Analysis; West Eurasian Steppes; Eneolithic; Early and Middle Bronze Age; Iron Age.

Die westeurasische Steppenzone wurde im Äneolithikum, in der Früh- und Mittelbronzezeit und der Eisenzeit von Gemeinschaften besiedelt, für die ein gewisser Grad an räumlicher Mobilität, zumeist in Zusammenhang mit ihrer Subsistenzwirtschaft, angenommen wird. In einer Promotionsstudie wurden Fragen nach Mobilität und Migration sowie Ernährung und Wirtschaftsweise dieser in unterschiedlichem Maß mobilen Gemeinschaften mittels Isotopenanalysen, genauer ⁸⁷Sr/⁸⁶Sr-, δ^{18} O-, δ^{15} N- und δ^{13} C-Analysen, nachgegangen. Die Anwendung dieser Methoden auf einen räumlich und zeitlich sehr weitgefassten Untersuchungsrahmen und auf eine in Relation dazu sehr geringe Datengrundlage stieß hier zwar sicherlich an ihre Grenzen, ermöglichte aber ebenso die Beantwortung einer Vielzahl an Fragestellungen.

Mobilität und Ernährung; Isotopenanalysen; westliche Eurasische Steppe; Äneolithikum; frühe und mittlere Bronzezeit; Eisenzeit.

1 Introduction

Archaeological research frequently focuses on questions concerning the mobility, migration, subsistence strategies and diet of prehistoric communities. In this respect the communities that inhabited the West Eurasian steppes in the 4th, 3rd and 1st millennia BC are of special interest and were the subject of a doctoral dissertation¹ which is summarized in this article.

The wide dispersion of homogeneous burial traditions and cultural remains as well as the numerical mismatch between settlement structures and burials have led researchers to regard Late Eneolithic and particularly Early Bronze Age steppe communities as leading a mobile form of life that is often described as semi nomadic or pastoralist. Animal bone assemblages from excavated settlements dating to the Early Bronze Age support this idea by providing evidence of a change to a subsistence economy based on predominant cattle husbandry.² This might be interpreted as an adjustment to changes in climate, since climate modeling suggests that an aridisation process began to occur approximately contemporaneously.³ The emergence of wagon (part) depositions in burial contexts suggests a potential correlation between this period's spatially effective innovations such as specialized mobile herding and the use of wagons and draught animals and a measurable increase

This PhD thesis entitled 'Prehistoric Mobility and Palaeodiet in Western Eurasia. Stable Isotope Analysis of Human Populations and Domesticated Animals between 3500 and 300 BC' was written within research group A II of the Excellence Cluster Topoi, which investigated the spatial effects of technological innovations and changing ways of life, and was defended on July 18th, 2012, Gerling 2012. It will be published entitled 'Prehistoric Mobility and Diet in the West Eurasian Steppes 3500 to 300 BC – An Isotopic Approach', Gerling (in press).

² Cf. e. g., Čenych, Antipina, and Lebedeva 1998, 244; Kaiser 2012, fig. 83–85.

³ Körper, Wagner, and Cubasch (in press); cf. also Weninger et al. 2009, esp. 34–50.

in mobility. In general, it can be assumed that the mobility level is most restricted in settled communities, while it gradually increases in semi-nomadic societies and peaks in mainly nomadic people such as the mounted nomads of the Scythian period. In addition to regular movements due to specialized herding practices, there is evidence suggesting that migrations into the Carpathian-Balkan regions occurred among the Early Bronze Age steppe people. Due to the fact that archaeological approaches have not yielded satisfactory answers to questions regarding the lifestyle, economy, interregional interactions and potential migrations of steppe communities, stable isotope analysis was applied so that answers could be found by scientific means.

Research Objectives and Data Sources 2

Key objectives were to reconstruct potential mobility and dietary patterns for each study site as well as to compare the data obtained from isotopic analysis at a regional and supraregional level. Furthermore, the isotopic data from the periods before and after approximately 3000 BC were compared in order to identify changes connected with the introduction of specialized stockbreeding, the early deposition of wagons in burial contexts and an incipient aridisation process. All these might be reasons for lifestyle shifts potentially implying an increased level of mobility. A basis of comparison for the Eneolithic, Early and Middle Bronze Age⁴ data was provided by samples dating to the Iron Age. Since the emergence of fully-fledged nomadism and mounted warfare are closely linked to the Scythian communities, (at least parts of) these populations can be considered highly mobile.⁵ Finally, the applied methods were tested to determine their potential and their limitations.

In this context almost 400 samples, including tooth enamel samples and references, deriving from 27 sites (Fig. 1) were selected for ⁸⁷Sr/⁸⁶Sr, δ¹⁸O, δ¹⁵N and δ¹³C analyses. The study covers a vast area, which was subdivided into sub-regions or single sites; Bulgaria and Hungary in the Carpathian-Balkan region, Central and Eastern Ukraine in the North Pontic region, the Kuban region, the northwest Caspian steppes and the Middle and Lower Volga region in Russia, and the Altai Mountains in Kazakhstan. The studied sites predominantly date to four different time periods: the late Eneolithic period in the second half of the 4th millennium BC, the Early and Middle Bronze Age with the Yamnaya culture, which thrived mainly in the first half of the 3rd millennium BC, and the Early and Developed Catacomb culture in the late first and the second half of the 3rd millennium BC, and finally, the Iron Age with the Scythian period corresponding to the 1st millennium BC. Altogether, 142 human specimens were selected for strontium and oxygen isotope analyses. Such analyses are frequently used in mobility studies and are commonly performed on tooth enamel, which is relatively stable against diagenetic alteration.⁶ Depending on the choice of tooth, enamel mineralization occurs over a period of several months to years and remains mostly unchanged in its chemical composition.7 Both primary and secondary dentition develops during childhood; therefore it reflects the isotopic signal of infancy and early youth.⁸ Furthermore, this means the isotopic signals of later stages in life cannot be determined by analyzing tooth enamel.

- E. g., Khazanov 1984, 19-21. 5
- Hillson 1996, 181, 224; Tütken, Vennemann, and Pfretzschner 2004, 92. 6
- Hillson 1996, 148-149.
- 8 Lowenstam and Weiner 1989, 147; Sealy, Armstrong, and Schirre 1995, 290.

Following the Russian terminology the Yamnaya culture belongs to an early and the Catacomb culture 4 to a subsequent phase of the Bronze Age.



Fig. 1 | Map of sites: 1 Smyadovo, 2 Benkovski, 3 Ovchartsi, 4 Boyanovo, 6 Balmazújváros, 7 Debrecen, 8 Püspökladány, 9 Sárrétudvari, 10 Dévaványa, 11 Kétegyháza, 12 Kirovograd, 13 Peshtchanka, 14 Vinogradnoe, 15 Shakhta Stepnaya, 16 Nevskoe, 17 Olennii, 18 Sukhaya Termista II, 19 Politotdelskoe, 20 Nikolaevka, 21 Podlesnyi, 22 Kalinovka (all 4th/3rd Millennium BC), 23 Alexandropol, 24 Babina Mogila, 25 Drana Kokhta, 26 Ordzhonikidze, 27 Zolotaya Balka, 28 Berel (all 1st Millennium BC), 29 Zauschwitz (Globular Amphora Culture, 4th/3rd Millennium BC). – 5 Uivar was investigated in another context.

51 human specimens⁹ were chosen for supplemental carbon and nitrogen isotope analysis. This type of analysis is used in dietary studies and is mainly applied to the collagen fraction of bone and tooth dentine. Unlike tooth enamel, bone reflects the last years and decades of an individual's lifetime,¹⁰ which is why the results of the mobility and dietary studies can only be tentatively compared.

In sampling, the principle of gaining representative chronological and chorological cross sections was observed. However the statistical relevance of sample sizes per site and sampled region, and the numerical consistency of sex, age and chronological groups, were unfortunately not taken into consideration. These factors complicated data evaluation significantly.

3 Archaeological Background

The earliest sampled skeletons date to the late Eneolithic period, which – in this area – covers the second half of the 4th millennium BC. During this period, a variety of heterogeneous burial traditions were distributed throughout the East European steppes. It is a matter of debate, however, whether these traditions equal cultural groups and/or anthropological identities.¹¹ In adapting to local ecological conditions, Late Eneolithic steppe communities are thought to have adopted different economy types such as hunting, farming and animal herding, and an economy based on mobile animal herding is proposed for some of these groups.¹² Wide ranging cultural interactions in the areas west

⁹ Results were obtained from 51 bones and 7 teeth deriving from 51 human individuals.

¹⁰ Knipper 2004, 611–615 including a detailed discussion on the turnover rate of bone.

¹¹ Rassamakin 1999, Rassamakin 2004.

¹² Rassamakin 1999, 147–151; Bunyatyan 2003, 272; Anthony 2007, 269.

of the North Pontic steppes and the Caucasus are in evidence, and migrations associated with the gradual decline of the Tripolye culture have been discussed.¹³

Despite burial mounds being present as early as the second half of the 4th millennium BC in the context of several Eneolithic steppe cultures, they did not become the predominant form of burial construction until the time of the Yamnaya or Pit Grave culture (dating to the late 4th to the middle or later 3rd millennium BC).¹⁴ The homogeneous burial tradition of the Yamnaya culture is widely distributed across the West Eurasian steppes from the southern Ural Mountains and into the Carpathian-Balkan region. Supraregional characteristics include supine burials with crouched legs or crouched burials, laid out in rectangular or oval pits and covered by burial mounds (kurgans). Burial pits may also be covered by wood or stone coverings. Ochre coloring, the addition of ceramics and bone pins, the deposition of wagon (parts) and the general scarcity of burial objects are further cultural elements common to the Yamnaya culture.¹⁵ Despite these unifying characteristics, regional variants can be distinguished. Although the economic basis of the Yamnaya communities is a subject of controversy, it is mainly considered to be based on mobile animal husbandry.¹⁶ Scant evidence of settlements and the distribution of burial mounds in the open steppes are also seen as indicators of an increased degree of mobility.¹⁷

An early phase of the Catacomb culture emerges in the first half of the 3rd millennium BC in the Northeast Pontic region and coexists with the Yamnaya culture for several centuries. Later, a developed form of the Catacomb culture spread across large parts of the North Pontic region between the lower and middle Volga and the Caspian Sea in the East and the Prut River and the mouth of the Danube in the West.¹⁸ Evidence of the kind of wide-ranging cultural interactions known to have taken place in the preceding period is mostly missing.¹⁹ Although there are a variety of distinct regional variants, particularly in the developed phase of the Catacomb culture, a number of general characteristics can be distinguished. Burials, ranging from supine positions on the back to tightly crouched ones, are executed in catacomb constructions underneath recently erected or already existing burial mounds. Burial objects vary regionally and are generally modest and uniform, although the number of objects increases in comparison to the preceding Yamnaya culture.²⁰ The most common objects are ceramic vessels and bone adornment such as hammer-headed pins in the early phase of the Catacomb culture. The entrances to the burial chambers may be blocked by stones or wood and chambers may be furnished with organic material. In some regional variants burial elements such as metal objects, wagon (part) depositions, ochre coloring and clay-modeled skulls occur.²¹

Five North Pontic necropolises of the 1st millennium BC were additionally selected for isotopic analysis, since a high mobility level among the Scythians is suggested by archaeological and specifically by written sources.²²

- 13 Rassamakin 2004, 184–185.
- 14 E. g., Kohl 2007, 264 [adapted from Trifonov (2001), 75 table 1 (in Russian)]; Rassamakin and Nikolova 2008, 67.
- 15 E. g., Kaiser 2011; cf. Shishlina 2008, 43–86 for Yamnaya characteristics in the Caspian Steppes.
- 16 E. g., Rassamakin 1999, 151–154; Bunyatyan 2003, 274–276; Shishlina 2008, 244.
- 17 Cf. Kohl 2007, 144.
- 18 Kaiser 2003, 2.

- 20 Kaiser 2011, 204–205.
- 21 Ślusarska 2006, 46; Shishlina 2008, 132–134; Otroschenko 2010, 32.
- 22 E. g., Parzinger 2004, 25–28 including ancient authors; Parzinger 2009, 17; Scoryi 2010, 70.

¹⁹ Lichardus and Lichardus-Itten 1995, 53; Kaiser 2003, 273–332.

4 Mobility and Migration

4.1 Fundamentals and Methods

Strontium and oxygen isotope analyses were applied to investigate mobility patterns. Strontium isotope analysis is based on differences in underlying geology, or more precisely, in the isotope ratios in rocks and associated sediments, which vary according to their age and composition.²³ Younger, rubidium-poor rocks result in lower ⁸⁷Sr/⁸⁶Sr ratios, while older rocks with higher rubidium concentrations yield higher ⁸⁷Sr/⁸⁶Sr ratios. Through weathering processes the ⁸⁷Sr/⁸⁶Sr signature of rocks reaches the soil and ground water, where it is taken up by plants. Without undergoing significant fractionation, the ⁸⁷Sr/⁸⁶Sr ratio enters animals and humans primarily through food, but also through drinking water and air, and is incorporated in hard tissues such as tooth and bone.²⁴

Oxygen isotope analysis, by contrast, depends on local variations in ratios of ¹⁸O to ¹⁶O in water that are caused by the following: distance from the ocean, temperature, precipitation and geographic location.²⁵ Through drinking water, and to a much lesser extent food and air, the oxygen isotope ratio of local precipitation water is taken up by animals and humans, and in contrast to strontium undergoes considerable fractionation in the process.²⁶

The ⁸⁷Sr/⁸⁶Sr and δ¹⁸O ratios of humans and animals are best determined by analyzing tooth enamel, due to its relatively high resistance to diagenetic alteration.²⁷ Comparing the strontium and oxygen isotope ratios in tooth enamel which represent the childhood with the expected and measured levels in the burial places enables differentiations to be made between 'local' and 'non-local' or migrated individuals. For this purpose an isotopic characterization of the surroundings of the burial mounds is needed. The expected regional oxygen isotope ranges in the study area were modeled on the basis of the Online Isotopes in Precipitation Calculator²⁸ and the modern precipitation data published by the International Atomic Energy Agency²⁹. Because of temporal climatic differences these values are not entirely equivalent to prehistoric values, which is why they were compared to the mean values measured in human and faunal tooth enamel and discussed with respect to their reliability. The large size of the study area made an initial area-covering modeling of expected values possible. The estimation of the 'local' ⁸⁷Sr/⁸⁶Sr range is more easily determined. An initial approximation of expected strontium isotope ratios is obtained by consulting a geological map³⁰. However, the underlying geology does not necessarily indicate the amount of biologically available strontium in the vicinity of the burial place.³¹ For this reason additional soil samples, plants and faunal remains as well as human dentine and bone samples were collected. A combination of a variety of references proved to be the most suitable basis for establishing the 'local' ⁸⁷Sr/⁸⁶Sr range, although not every site exhibited this kind of diversity. Site-specific ⁸⁷Sr/⁸⁶Sr ranges were calculated based on the means of all the references, taking into consideration double standard variations and excluding outliers that may have been contaminated.

Finally, maps of expected values were created for each study region on the basis of the estimated 'local' strontium and oxygen isotope ranges.

24 E. g., Knipper 2004; Bentley 2006.

²³ Faure 1977; Ericson 1985.

²⁵ Sharp 2007, 80-86.

²⁶ Hoefs 1997, 3-18.

²⁷ Tütken, Vennemann, and Pfretzschner 2004, 92.

²⁸ http://wateriso.utah.edu/waterisotopes/pages/data_access/oipc.html (visited on 02/06/2012); Bowen 2010.

²⁹ http://www-naweb.iaea.org/napc/ih/index.html (visited on 12/14/2011).

³⁰ Asch 2005.

³¹ Cf. Price, Burton, and Bentley 2002; Bentley 2006; Evans et al. 2010.

4.2 Results

Although theories of mobility are frequently mentioned in archaeological isotope studies, they are rarely effectively applied to these studies. While familiar theories of mobility and migration are summarized in this study, their application to the data is relatively complicated since the cultural groups under investigation are associated with a number of elements of uncertainty: The boundaries of the Eneolithic steppe cultures as well as the regional variants of the Bronze Age Yamnaya and Catacomb cultures are only vaguely defined and discussed in Russian and Ukrainian research. Furthermore, the economic basics are much debated and are described as implying some kind of increased mobility level,³² without the level being specified. The ranges and directions of mobility remain a subject of speculation. This is mainly due to the scarcity of camps and permanent settlements and the infrequency of archaeological investigations on the subject. Multiple temporary stays are often indicated, for example in the northwest Caspian region,³³ but multi-phase long-lasting settlements also occur, such as Mikhailovka in southern central Ukraine.³⁴ However detailed references for potential migration cycles, such as circular or resource-related cycles, do not exist. Furthermore, a mobile community's last place of residence does not necessarily coincide with its burial places. The latter issue calls into question the validity of collecting reference samples for use in establishing 'local' isotopic signatures in the kurgan environment.

As mentioned previously, 87 Sr/ 86 Sr and δ^{18} O analyses depend on a variety of factors; while a human specimen's 87 Sr/ 86 Sr ratio basically depends on that of the underlying geology, the δ^{18} O ratio is relative to various factors like temperature, precipitation, altitude, latitude, and distance from the ocean. A combination of 87 Sr/ 86 Sr and δ^{18} O analyses allowed very good results to be obtained and enabled isotopic distinctions to be made for the majority of the sampled regions and the identification of outlier specimens (Fig. 2). 35

At the site level, strontium isotope analysis revealed clear tendencies. However, comparisons at the intra- and inter-regional levels were complicated by frequent differences in the number of sites per study region and the sample sizes per site. Sites with consistent ⁸⁷Sr/⁸⁶Sr values could be distinguished from those that showed higher variability in their strontium isotope values. These patterns were not necessarily repeated in the δ^{18} O values, and sample populations characterized by relatively homogeneous ⁸⁷Sr/⁸⁶Sr values were repeatedly combined with more variable δ^{18} O values, whilst sites with more varying ⁸⁷Sr/⁸⁶Sr values were often characterized by less varied δ^{18} O values (Fig. 3).

The combination of the results of both ⁸⁷Sr/⁸⁶Sr and δ¹⁸O analyses enabled a distinction to be drawn between different mobility patterns. However the question must remain open whether these differences are related to larger mobility ranges, to differences in social organization or to varying data sets. Homogenous isotopic results are repeatedly associated with the use of the kurgans during just one cultural period, perhaps equivalent to one single community, while widely distributed isotopic results often correlate to a diachronic use of the burial mounds. Nevertheless, there are also examples that prove the opposite. Expected strontium and oxygen values for the North Pontic region were modeled based on a geological map. The results suggest short-range mobility within regions of varying strontium but similar oxygen isotope ratios, e. g. for Kirovograd, while long-range mobility is suggested between regions of similar strontium but varying oxygen isotope

33 Shishlina, Gak, and Borisov 2008.

³² Koryakova and Epimakhov 2007, 215–216; Frachetti 2008, 20, 44; Kaiser 2010a, 195.

³⁴ Anthony 2007, 320–321.

In this paper measured $\delta^{18}O_{carbonate}$ values were converted to $\delta^{18}O_{(drinking)water}$ values following the equation by Longinelli 1984. The equation by Chenery et al. 2012 will be used in the publication of the PhD thesis Gerling (in press).

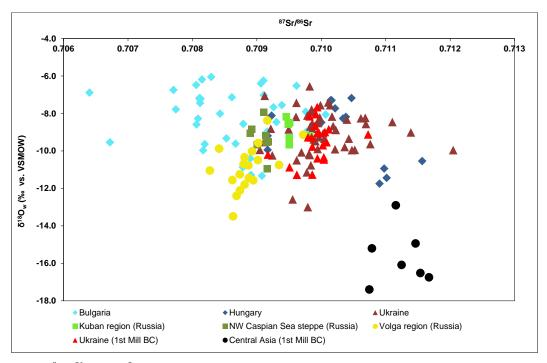


Fig. 2 | 87 Sr/ 86 Sr and $\delta {}^{18}$ O_{water} values of all tooth enamel samples with main clusters encircled by similar colors according to regions: Bulgaria (turquoise), Hungary (blue), Ukraine (dark red), Russia: Northwest Caspian Steppes (dark green), Kuban region (green), Volga region (yellow), Iron Age Ukraine (light red) and Iron Age Central Asia (black, humans only).

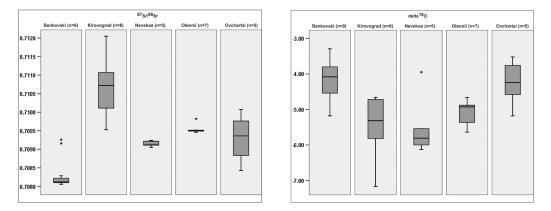


Fig. 3 | Box plots featuring sites with stable 87 Sr/ 86 Sr but varying $\delta^{18}O_{carbonate}$ values (e. g., Benkovski, Nevskoe, Olennii) or non-uniform 87 Sr/ 86 Sr and varying or uniform $\delta^{18}O_{carbonate}$ values (e. g., Kirovograd, Ovchartsi).

ratios, e. g. for Vinogradnoe. However, the results for Vinogradnoe might be influenced by the 1 to 2 increase in δ^{18} O values in those teeth that mineralize during breastfeeding.³⁶

Intra- and inter-regional comparisons were complicated by diverse strategies in reference sampling. Without taking into account the fact that some reference samples are more reliable than others, it can be suggested that the data for the Eneolithic and the Yamnaya period is the most widely distributed, particularly in the Carpathian-Balkan region and especially in ⁸⁷Sr/⁸⁶Sr (Fig. 4). By contrast, only limited distributions are attested for the Early (and Developed) Catacomb culture. The presence of chronological differences

36 Wright and Schwarcz 1998.

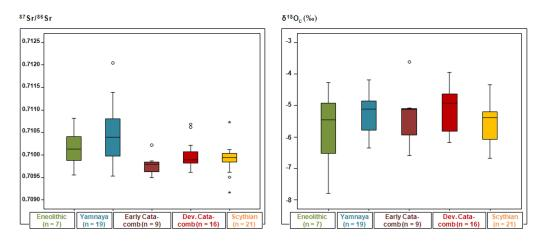


Fig. 4 | Box plots of the 87 Sr/ 86 Sr and $\delta {}^{18}$ O_{carbonate} variability of the North Pontic samples by chronological period. Differences might also depend on the varying geographic locations of the sites.

seems to indicate a minor shift in isotope patterns³⁷ at the end of the 4th millennium BC, which might be associated with climatic change and/or the appearance of partly mobile pastoralism. The shift in the oxygen isotope ratios to less negative values from the Yamnaya period onwards can potentially be explained by discrepancies in the sampling strategy. The relatively restricted ranges of isotope values obtained from the Scythian samples in the North Pontic region³⁸ can be interpreted as evidence that mobility was either limited or resistant to isotope analysis due to the presence of wide-ranging homogenous isotope ratios in this region. The geographic dispersion of the sites and the presence of isotopic variations within the sites argue against their comprising a single residence community.

Faunal mobility was investigated in two case studies: In one case sequential strontium and oxygen isotope analyses were conducted on a triple cattle deposition from Zauschwitz, Germany, which is affiliated with the Globular Amphora culture that is chronologically parallel to the Yamnaya culture, in another, analyses were conducted on five horses from the Scythian period site of Berel in the Kazakh Altai Mountains. For Berel the results of the analysis suggest that some humans and horses originated in regions that significantly differ in respect to both geology and climate. An interpretation of regular mobility, possibly in seasonal cycles, was strengthened by the results of ⁸⁷Sr/⁸⁶Sr laser ablation measurements. Although changes of location due to trade or warfare cannot be excluded, the most probable interpretation attributes regular patterns to movements connected with transhumance.

Migration is one distinct type of mobility. In the context of the Early Bronze Age Yamnaya culture migration, movements between the North Pontic steppes and the East European steppe-like regions to the west are a subject of debate. The core zone of the regional variants of the Yamnaya culture is located between the Ural Mountains and the lower Danube, but the burials in the Yamnaya tradition are distributed not only in these regions but also in some areas of the Carpathian-Balkan region.³⁹ The cultural similarities imply intensive cultural interactions, probably associated with human migration.

^{37 87}Sr/86Sr values according to chronological groups vary significantly [One-way ANOVA: p < 0.01 (all samples), p = 0.002 (North Pontic)]. A post hoc test (Tukey HSD) revealed that only Yamnaya and Developed Catacomb culture vary on a 5 % level of significance. This is also true for the Eneolithic and Yamnaya samples.</p>

³⁸ No statistically significant difference between the samples of the Iron Age period and those of the preceding periods (T-test: δ^{18} O: t = 1.19, p = 0.238; 87 Sr/ 86 Sr: t = 1.65, p = 0.104).

³⁹ Heyd 2011, 530–531.

David W. Anthony argues that the cultural contacts between the North Pontic steppes and the Carpathian-Balkan region in the Eneolithic but especially in the Early Bronze Age are a prime example of a migration.⁴⁰ According to Anthony, a migration can be initiated by push and pull factors.⁴¹ In the case of the Yamnaya cultural communities, these are factors like climatic changes in the steppes or the search for new pastures in the Carpathian Basin or raw material deposits in the Carpathians. Anthony's migration model includes several phases:42 In the first, 'leapfrogging' phase, 'scouts' leave their region of origin and collect information on potential migration regions. In the next phase one or several groups of migrants follow the 'scouts' to the region of choice. According to Anthony these migration movements were associated with the collapse of the settled communities in the Northwest and West Pontic regions. In these phases archaeological records take the form of isolated import finds which occur along the migration routes and in the migration area, while a mixture of cultural elements begins only in the subsequent phase of 'establishment' in the migration area. In a potential phase of 'return migration' culturally mixed elements as well as the cultural remains of other local groups or cultures are sometimes taken back to the region of origin. Anthony's model provides a substantial basis for further considerations, although a number of facts such as new ¹⁴C dates, for example, make Anthony's version of a Yamnaya migration highly improbable.43

However, a number of complications occur when migration models are applied to this study: Firstly, an individual's isotope signature does not change abruptly when the place of residence changes, but only gradually in association with a longer journey, thus leading to a mixed isotopic signal. Since tooth enamel mineralizes mainly during childhood, the isotopic signature of an individual who migrated later in life should only reflect the isotopic signal of the North Pontic or North West Pontic region. Migrations that occur at some stage in the childhood during the period of tooth enamel mineralization, in contrast, should result in mixed isotopic signals. However, due to unknown migration routes these mixed isotopic signals are hard to detect. Migration routes along the Danube River or across the Carpathian Mountain passes into the Carpathian Basin, for example, might result in similar or identical mixed isotopic signals.

Secondly, 'non-local' isotope ratios do not always agree with the archaeological evidence. Ideally, an individual who has migrated exhibits differences in the burial tradition as well as 'non-local' strontium and oxygen isotope ratios. The best conditions for identifying migration arise when an individual leaves the distribution area of the archaeological culture as well as its original strontium and oxygen isotope regions.⁴⁴ Burials from the Carpathian-Balkan region dating to the Eneolithic and Bronze Age are a good illustration of this. Most of the Bulgarian and Hungarian specimens conform to the 'local' isotope ranges, while only a few deviate from the expected isotope ranges for these regions (Fig. 5).

Most of the human specimens from the Eneolithic cemetery of Smyadovo, Bulgaria deviate from the 'local' ranges in respect to either their δ^{18} O or their 87 Sr/ 86 Sr ratios. Consideration could be given to whether the much depleted oxygen isotope ratios can be attributed to the individuals' originating from further Northeast, to their having any connection with the nearby Balkan Mountains, such as the consumption of drinking water from rivers originating in the mountains, or to climatic differences between the Eneolithic and the Early Bronze Age.

Half of the human specimens at the Hungarian site Sárrétudvari-Őrhalom are significant outliers in respect to both isotopic systems. Four of them fit the Hungarian site's

⁴⁰ Cf. Anthony 1990; Anthony 1997.

⁴¹ Anthony 1990, 899; Anthony 1997, 22.

⁴² Cf. Anthony 1990, 902–904.

⁴³ Kaiser 2010b.

⁴⁴ Cf. model as in Tütken 2010, 45 fig. 6.

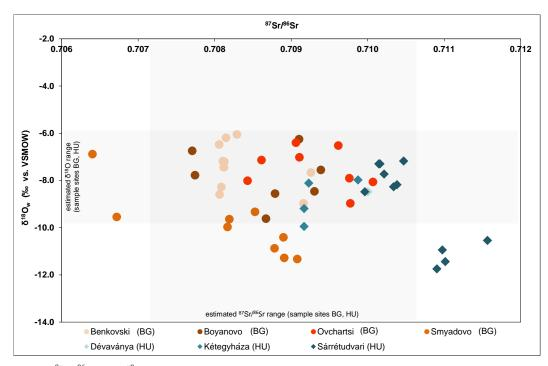


Fig. 5 $| {}^{87}$ Sr/ 86 Sr and δ^{18} O_{water} values of human individuals from the Carpathian-Balkan sample sites. Most samples fall within the expected local isotopic ranges.

profile, while four others are statistically significant outliers. The archaeological evidence, the *Lockenringe* and foreign types of copper axes and copper daggers, additionally indicate that the individuals either immigrated or spent time away from their local residence in childhood. The combination of more radiogenic strontium and more negative oxygen isotope ratios points to regions with older geology and lower temperatures, like mountains or regions further east. Further, parallels to the ceramic inventories of the Transylvanian Livezile cultural group⁴⁵ may imply a connection to the Carpathians, potentially involving transhumance practices.⁴⁶

5 Paleodiet

5.1 Fundamentals and Methods

True to the motto 'You are what you eat', stable isotope analysis facilitates the reconstruction not only of mobility but also of dietary patterns. Carbon and nitrogen isotope analysis is usually applied in exploring diet and subsistence in ancient communities.⁴⁷ Since an economy based on specialized cattle husbandry is suggested for both the Yamnaya and Catacomb culture communities, an isotopic investigation of the proportions of terrestrial and other food components was attempted.

Carbon isotope analysis helps to distinguish between food webs based on two different photosynthesis cycles:⁴⁸ C₃ plants and their consumers are characterized by depleted carbon isotope ratios while nutrition based on C₄ plants results in less depleted ones. Higher values are also characteristic for consumers of a diet based on marine food, whereas

⁴⁵ Cf. Kulcsár 2009; Ciugudean 2011.

⁴⁶ Gerling, Heyd, et al. 2012; Gerling, Bánffy, et al. 2012.

⁴⁷ Cf. Katzenberg 2008 for a detailed overview.

⁴⁸ Sharp 2007, 153–157.

freshwater resources result in rather depleted but highly variable isotope ratios. In addition, temperature and precipitation, elevation above sea level and the seasonal growing periods of the plants are factors influencing the body's carbon content.⁴⁹

Nitrogen isotope analysis, in addition, enables distinctions to be drawn between individual consumers' levels within a food web.⁵⁰ Plants are on the lowest level of the food web and show nitrogen values of about 3 ‰, while the nitrogen values of herbivores on the second trophic level and carnivores on the succeeding level are enriched by 3 to 5 ‰ each.⁵¹ Since aquatic food webs include more trophic levels, consumers of freshwater and marine resources have on average even higher nitrogen isotope ratios. In addition to the position in the food web additional factors like differences in metabolism, geographic position of and climatic conditions at the sites as well as nursing periods influence a consumer's δ^{15} N value.⁵²

Since carbon and nitrogen isotope values depend on diet, it can be assumed that different economic systems correlate with variations in the stable isotope patterns of the consumers. It has been shown in previous studies that farming communities generally exhibit lower δ^{13} C and δ^{15} N values⁵³ than typically isotopically enriched individuals in hunter-gatherer societies.⁵⁴ Therefore, if Early Bronze Age steppe communities did in fact change to a subsistence economy based on mobile cattle herding, as the archaeological evidence suggests, this might be detectable by stable isotope analysis. Such a change would lead to increased consumption of meat (and milk products), thus resulting in elevated δ^{15} N ratios, and possibly even elevated δ^{13} C values, due to the consumption of uncultivated C₄ steppe grasses. There are a number of unknowns, such as the proportions of C₃ and C₄ plants in the study region and the possible occurrence of climatic changes that would also lead to elevated δ^{15} N ratios. Based on investigations of the paleosoil in burial mounds and several pollen analysis studies, it has been suggested that an aridisation process took place in the 3rd millennium BC in the East European steppes.⁵⁵

5.2 Results

The paleodietary study was conducted on the remains of human individuals from three sites in modern Bulgaria, four sites in the Ukraine and one site in the Kuban region in modern Russia. In summary, it can be stated that the diet was mainly site- and region-specific (Fig. 6). A positive correlation existed between the δ^{13} C and δ^{15} N values. Furthermore, a strong correlation was established between nitrogen isotope ratios and geographical locations, especially with regard to longitude, pointing to an east-west gradient in the nitrogen isotope ratios and spatially varying climatic conditions.

However, deeper insight into the diet of Eneolithic and Early and Middle Bronze Age humans in the investigated regions requires an increase in both human and animal sample sizes and the establishment of a reconstructed food web, which would further provide the basis for the development of 'mixing models' with two or more 'end member' food components. Nevertheless, it can be hypothesized that the diet of all West Pontic individuals was based on C₃ plants, C₃ plant consumers⁵⁶ and products derived from them. Analysis of specimens from the Eneolithic site Smyadovo show isotopic values that

⁴⁹ Bentley and Knipper 2005, 632.

⁵⁰ E. g., Schoeninger and DeNiro 1984.

⁵¹ Hedges and Reynard 2007, 1241.

⁵² Ambrose 1991.

⁵³ E.g., Dürrwächter et al. 2006; Nehlich et al. 2009 on the Neolithic Linearbandkeramik societies.

⁵⁴ E. g., Drucker and Bocherens 2004; Stevens, Jacobi, and Higham 2010 on Paleolithic humans.

⁵⁵ Shishlina, Sevastyanov, and Hedges 2012, 187 fig. 5, 6 with further literature.

⁵⁶ Mean values fauna (mainly deriving from other studies in the same study region): δ^{13} C -19.94 ‰, δ^{15} N 5.58 ‰.

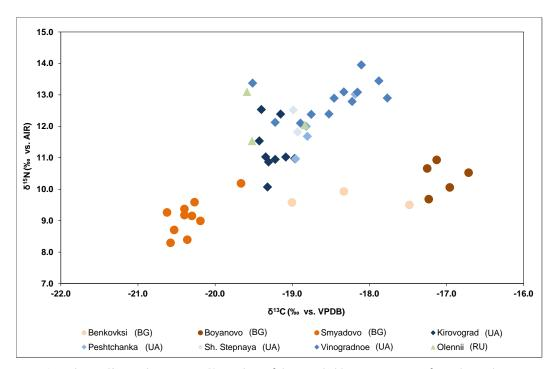


Fig. 6 | Carbon (δ^{13} C) and nitrogen (δ^{15} N) values of the sampled human specimen from the study sites in the West Pontic (Bulgaria, circles), the North Pontic (Ukraine, diamonds) and the Kuban region (Russia, triangles).

are typical for societies living on agriculture and livestock farming, whereas those from the other two Bronze Age sites show that C_4 plants exerted increased influence. This can potentially be attributed to dietary changes or changes in agricultural activities, e. g. the cultivation of C_4 plants such as millet. Due to the geographic location of the sites the addition of marine elements to a diet based on C_3 and C_4 plants is rather improbable.

 C_3 plants and C_3 herbivores also comprise the predominant dietary component for North Pontic individuals, with C_4 plants exerting moderate influence. The shift in $\delta^{15}N$ ratios between the human individuals in the West Pontic and those in the North Pontic and South Russia can be explained by a combination of reasons: The small sample of herbivores subjected to $\delta^{13}C$ and $\delta^{15}N$ analysis in this study and those examined in further studies in the same region revealed enriched $\delta^{15}N$ values due to drier climatic conditions.⁵⁷ Since the shift is smaller for herbivores than for humans, varying climatic conditions cannot be the only reason for the prevalence of significantly higher $\delta^{15}N$ values among humans from the North Pontic region and Southern Russia in comparison to Bulgaria. It is likely that a significant proportion of freshwater fauna like fish was added to the diet of populations from the North Pontic and the Kuban region during the Eneolithic and Bronze Age. On the basis of earlier light stable isotope studies in the Ukrainian and south Russian steppes,⁵⁸ it can be argued that fishing was a major subsistence activity during these periods.

Statistical tests with strong limitations were applied, since group sample sizes were mostly too small. However, chronological variations have been statistically confirmed

⁵⁷ The North Pontic fauna exhibits only a mild degree of enrichment, but a significant difference can be found in Southern Russia. Means fauna (this study and further studies in the same study regions): North Pontic δ¹³C -20.54 ‰, δ¹⁵N 5.8 ‰, South Russia δ¹³C -19.4 ‰, δ¹⁵N 8.9 ‰. In addition to drier climatic conditions grazing on salt marshes might provide an explanation.

⁵⁸ E. g., Lillie, Budd, and Potekhina 2011 (with older literature); Privat 2004; Shishlina 2008; Shishlina, Gak, and Borisov 2008; Shishlina, Sevastyanov, and Hedges 2012.

despite the absence of a decisive chronological trend.⁵⁹ Furthermore, no variations associated with differences in sex could be detected.⁶⁰ Minor variations existed between children and adults, which might be indicators of a meat- or fish-enriched diet in adulthood, but the differences are very small.⁶¹

6 Conclusions

The degree of mobility and hence of economic change is difficult to detect in non- or semisedentary communities where mobility patterns and ranges are unknown and few settlements have been found. Vague cultural borders and economic bases, as well as uncertainty regarding whether burial and residence places are identical, make it difficult to adopt theories and hypotheses. Nevertheless, the combination of strontium and oxygen isotope analysis enabled an isotopic characterization of each site and region and the identification of outliers, often in agreement with the archaeological evidence. Differences in space and time became apparent; between the West and the North Pontic in respect to chorology and between the Eneolithic/Yamnaya and Catacomb culture in respect to chronology. No higher degree of mobility was identified isotopically in respect to exceptional graves like wagon burials or age, sex and (social) status. The data obtained from ⁸⁷Sr/⁸⁶Sr and δ^{18} O analysis neither entirely confirms nor decisively rules out the possibility that migrations occurred into the regions southwest of the distribution areas of the Eneolithic steppe cultures and the Early Bronze Age cultures of the North Pontic region. Although some specimens certainly deviate from the 'local' isotope ranges and therefore indicate the presence of migrants, a conclusion that is often further supported by archaeological evidence, there is no certain connection with the North Pontic region.

The diet of the Eneolithic and Early Bronze Age communities in the study region shows large regional differences, although it is generally dominated by C_3 plants and C_3 herbivores. Moreover, C_4 plants and aquatic resources also exert an influence. A potential change in the Early Bronze Age subsistence economy cannot be conclusively determined based on this data.

This study explores an extremely large area and focuses on a region which has formerly only been investigated by individual, small-scale studies. It became apparent that the sampling of such a vast study area is extremely complicated, and sampling strategies certainly need to follow the same standards as those used when investigating single sites. Statistically relevant sample sizes for human specimens as well as food and water sources and the isotopic characterization of the more immediate surroundings are required to enable distinct conclusions to be drawn. It could be shown that the study area is isotopically distinguishable, however, which would provide a sound basis for future studies in the same area involving isotope analyses. Although questions about the mobility and dietary patterns and migrations of the Eneolithic, Early and Middle Bronze Age and Iron Age individuals in the West Eurasian steppes have been given preliminary rather than conclusive answers, this study represents an excellent starting point for further isotope work.

⁵⁹ Significant difference in δ^{15} N between the chronological groups in the North Pontic (Kruskal-Wallis test: p = 0.003). Samples from all chronological periods are only represented from Vinogradnoe and show significant chronological differences (One-way ANOVA: δ^{13} C: p < 0.001; δ^{15} N: p = 0.01).

⁶⁰ Sex determination only done for North Pontic specimens (One-way ANOVA: δ^{15} N: p = 0.51; δ^{13} C: p = 0.19).

⁶¹ Differences between the age groups were not statistically significant (One-way ANOVA: δ^{15} N: p = 0.72; δ^{13} C: p = 0.46).

References

Ambrose 1991

H.S. Ambrose. "Effects of Diet, Climate and Physiology on Nitrogen Isotope Abundances in Terrestrial Foodwebs". *Journal of Archaeological Science* 18 (1991), 293–317.

Anthony 1990

D.W. Anthony. "Migration in Archaeology: The Baby and the Bathwater". *American Anthropologist* 92 (1990), 895–914.

Anthony 1997

D.W. Anthony. "Prehistoric Migration as Social Process". In *Migrations and Invasions in Archaeological Explanation*. Ed. by J. Chapman and H. Hamerow. BAR International Series 664. Oxford, 1997, 21–32.

Anthony 2007

D.W. Anthony. *The Horse, the Wheel, and Language: How Bronze Age Riders from the Eurasian Steppes Shaped the Modern World*. Princeton, 2007.

Asch 2005

K. Asch. *The 1:5 Million International Geological Map of Europe and Adjacent Areas*. Hannover, 2005. http://www.bgr.de/app/igme5000/igme_frames.php (visited on 01/12/2013).

Bentley 2006

R.A. Bentley. "Strontium Isotopes from the Earth to the Archaeological Skeleton: A Review". *Journal of Archaeological Method and Theory* 13 (2006), 135–187.

Bentley and Knipper 2005

R.A. Bentley and C. Knipper. "Geographical Patterns in Biologically Available Strontium, Carbon and Oxygen Isotope Signatures in Prehistoric SW Germany". *Archaeometry* 43.3 (2005), 629–644.

Bowen 2010

G.J. Bowen. *The Online Isotopes in Precipitation Calculator*. 2010. http://waterisotopes.org (visited on 02/06/2012).

Bunyatyan 2003

K.P. Bunyatyan. "Correlations between Agriculture and Pastoralism in the Northern Pontic Steppe Area during the Bronze Age". In *Prehistoric Steppe Adaptation and the Horse*. Ed. by M. Levine, C. Renfrew, and K. Boyle. Cambridge, 2003, 269–286.

Čenych, Antipina, and Lebedeva 1998

E.N. Čenych, E.E. Antipina, and E.J. Lebedeva. "Produktionsformen der Urgesellschaft in den Steppen Osteuropas (Ackerbau, Viehzucht, Erzgewinnung und Verhüttung)". In *Das Karpatenbecken und die osteuropäische Steppe. Nomadenbewegung und Kulturaustausch in den vorchristlichen Metallzeiten (4000–500 v.Chr.)* Ed. by B. Hänsel and J. Machnik. Südosteuropa-Schriften 20, Prähistorische Archäologie in Südosteuropa 12. München and Rahden/Westf., 1998, 233–252.

Chenery et al. 2012

C.A. Chenery, V. Pashley, A.L. Lamb, H.J. Sloane, and J.A. Evans. "The Oxygen Isotope Relationship between the Phosphate and Structural Carbonate Fractions of Human Bioapatite". *Rapid Communications in Mass Spectrometry* 26.3 (2012), 309–319.

Ciugudean 2011

H. Ciugudean. "Mounds and Mountains: Burial Rituals in Early Bronze Age Transylvania". In *Bronze Age Rites and Rituals in the Carpathian Basin*. Ed. by S. Berecki, R.E. Németh, and B. Rezi. Târgu Mureş, 2011, 21–57.

Drucker and Bocherens 2004

D. Drucker and H. Bocherens. "Carbon and Nitrogen Stable Isotopes as Tracers of Change in Diet Breadth during Middle and Upper Palaeolithic in Europe". *International Journal of Osteoarchaeology* 14 (2004), 162–177.

Dürrwächter et al. 2006

C. Dürrwächter, O.E. Craig, G. Taylor, M.J. Collins, J. Burger, and K.W. Alt. "Beyond the Grave: Variability in Neolithic Diets in Southern Germany". *Journal of Archaeological Science* 33 (2006), 39–48.

Ericson 1985

J.E. Ericson. "Strontium Isotope Characterization in the Study of Prehistoric Human Ecology". *Journal of Human Evolution* 14 (1985), 503–514.

Evans et al. 2010

J.A. Evans, J. Montgomery, G. Wildman, and N. Boulton. "Spatial variations in biosphere 87Sr/86Sr in Britain". *Journal of the Geological Society* 167 (2010), 1–4.

Faure 1977

G. Faure. Principles of Isotope Geology. New York et al., 1977.

Frachetti 2008

M.D. Frachetti. *Pastoralist Landscapes and Social Interaction in Bronze Age Eurasia*. Berkeley, Los Angeles, and London, 2008.

Gerling (in press)

C. Gerling. *Prehistoric Mobility and Diet in Western Eurasia* 3500 to 300 cal BC – An Isotopic Approach. Vol. 25. Topoi – Berlin Studies of the Ancient World. Berlin. In press.

Gerling 2012

C. Gerling. Prehistoric Mobility and Palaeodiet in Western Eurasia. Stable Isotope Analysis of Human Populations and Domesticated Animals between 3500 and 300 BC. PhD thesis. Freie Universität Berlin, 2012.

Gerling, Bánffy, et al. 2012

C. Gerling, E. Bánffy, J. Dani, K. Köhler, G. Kulcsár, A.W.G. Pike, V. Szeverényi, and V. Heyd. "Immigration and Transhumance in the Early Bronze Age Carpathian Basin: the Occupants of a *kurgan*". *Antiquity* 86.334 (2012), 1097–1111.

Gerling, Heyd, et al. 2012

C. Gerling, V. Heyd, A. Pike, E. Bánffy, J. Dani, G. Köhler, K.G. Kulcsár, E. Kaiser, and W. Schier. "Identifying Kurgan Graves in Eastern Hungary – A Burial Mound in the Light of Strontium and Oxygen Isotope Analysis". In *Population Dynamics in Prehistory and Early History. New Approaches Using Stable Isotopes and Genetics*. Ed. by E. Kaiser, J. Burger, and W. Schier. Vol. 5. Topoi – Berlin Studies of the Ancient World. Berlin, 2012, 165–176.

Hedges and Reynard 2007

R.E.M. Hedges and L.M. Reynard. "Nitrogen Isotopes and the Trophic Level of Humans in Archaeology". *Journal of Archaeological Science* 34 (2007), 1240–1251.

Heyd 2011

V. Heyd. "Yamnaya Groups and Tumuli West of the Black Sea". In Ancestral Landscapes: Burial Mounds in the Copper and Bronze Ages (Central and Eastern Europe – Balkans – Adriatic – Aegean, 4th–2nd millennium BC). Ed. by E. Borgna and S. Müller-Celka. Vol. 58. Travaux de la Maison de l'Orient et de la Méditerranée. International Conference, Udine/Italy, May 15th–18th 2008. Lyon, 2011, 529–549.

Hillson 1996

S. Hillson. Dental Anthropology. Cambridge, 1996.

Hoefs 1997

J. Hoefs. Stable Isotope Geochemistry. Berlin, 1997.

Kaiser 2003

E. Kaiser. *Studien zur Katakombengrabkultur zwischen Dnepr und Prut*. Vol. 14. Archäologie in Eurasien. Mainz, 2003.

Kaiser 2010a

E. Kaiser. "Migrationen in der Vorgeschichte am Beispiel der Jamnaja-Kultur im nordpontischen Steppenraum". *Mitteilungen der Berliner Gesellschaft für Anthropologie, Ethnologie und Urgeschichte* 31 (2010), 191–210.

Kaiser 2010b

E. Kaiser. "Rezension zu: D.W. Anthony, The Horse, the Wheel and the Language. How Bronze Age Riders shaped the World (2007)". *Kratylos* 55 (2010), 35–44.

Kaiser 2011

E. Kaiser. "Egalitäre Hirtengesellschaft versus Nomadenkrieger? Rekonstruktion einer Sozialstruktur der Jamnaja- und Katakombengrabkulturen (3. Jt. v. Chr.)" In *Sozialar-chäologische Perspektiven: Gesellschaftlicher Wandel* 5000–1500 v. Chr. zwischen Atlantik und Kaukasus. Ed. by S. Hansen and J. Müller. Darmstadt, 2011, 193–210.

Kaiser 2012

E. Kaiser. Der osteuropäische Steppenraum im 3. Jt. v. Chr. – Kulturhistorische Studien zu Subsistenzwirtschaft und Interaktionen mit benachbarten Räumen. Habilitation. Freie Universität Berlin, 2012.

Katzenberg 2008

M.A. Katzenberg. "Stable Isotope Analysis: A Tool for Studying Past Diet, Demography, and Life History". In *Biological Anthropology and the Human Skeleton*. Ed. by M.A. Katzenberg and S.R. Saunders. Hoboken/New Jersey, 2008, 413–441.

Khazanov 1984

A.M. Khazanov. The Nomads and the Outside World. Cambridge, 1984.

Knipper 2004

C. Knipper. "Die Strontiumisotopenanalyse: Eine naturwissenschaftliche Methode zur Erfassung von Mobilität in der Ur- und Frühgeschichte". *Jahrbuch des Römisch-Germanischen Zentralmuseums* 51.2 (2004), 589–685.

Kohl 2007

Ph.L. Kohl. The Making of Bronze Age Eurasia. Cambridge, 2007.

Körper, Wagner, and Cubasch (in press)

J. Körper, S. Wagner, and U. Cubasch. "Mediterranes Klima – Klimawandel in der Antike". In Antike und moderne Wasserspeicherung, Conference Volume Pantelleria, Italy, 11.5.–14.5.2011. Ed. by A. A. Gerdes, Th. Schäfer, J. Heinrichs, and F. Schön. In press.

Koryakova and Epimakhov 2007

L.V. Koryakova and A. Epimakhov. *The Urals and Western Siberia in the Bronze and Iron Ages*. New York, 2007.

Kulcsár 2009

G. Kulcsár. *The Beginnings of the Bronze Age in the Carpathian Basin: the Makó-Kosihy-Căka and the Somogyvár-Vinkovci Cultures in Hungary*. Vol. 23. Varia Archaeologica Hungarica. Budapest, 2009.

Lichardus and Lichardus-Itten 1995

J. Lichardus and M. Lichardus-Itten. "Nordpontische Beziehungen während der frühen Urgeschichte Bulgariens". *Thracia* 11 (1995), 31–62.

Lillie, Budd, and Potekhina 2011

M. Lillie, Ch. Budd, and I. Potekhina. "Stable Isotope Analysis of Prehistoric Populations from the Cemeteries of the Middle and Lower Dnieper Basin, Ukraine". *Journal* of Archaeological Science 38 (2011), 57–68.

Longinelli 1984

A Longinelli. "Oxygen Isotopes in Mammal Bone Phosphate: A New Tool for Palaeohydrological and Palaeoclimatological Research". *Geochimica et Cosmochimica Acta* 48 (1984), 385–390.

Lowenstam and Weiner 1989

H.A. Lowenstam and S. Weiner. On Biomineralization. New York and Oxford, 1989.

Nehlich et al. 2009

O. Nehlich, J. Montgomery, J. Evans, S. Schade-Lindig, S.L. Pichler, M.P. Richards, and K.W. Alt. "Mobility or Migration: A Case Study from the Neolithic Settlement of Nieder-Mörlen (Hessen, Germany)". *Journal of Archaeological Science* 36 (2009), 1791–1799.

Otroschenko 2010

V. Otroschenko. "Die Katakombengrab-Kultur". In *Goldener Horizont.* 4000 *Jahre in der Ukraine*. Ed. by J. Leskovar and M.-Ch. Zingerle. Weitra, 2010, 30–33.

Parzinger 2004

H. Parzinger. Die Skythen. München, 2004.

Parzinger 2009

H. Parzinger. "Die frühen Reiternomaden der eurasischen Steppe: Neue Lebens- und Gesellschaftsformen zwischen Jenissei und Unterer Donau". In *Das Gold der Steppe. Fürstengräber jenseits des Alexanderreichs*. Ed. by W. Seipel. Wien, 2009, 16–29.

Price, Burton, and Bentley 2002

T.D. Price, J.H. Burton, and R.A. Bentley. "The Characterization of Biologically Avail-

able Strontium Isotope Ratios for the Study of Prehistoric Migration". *Archaeometry* 44.1 (2002), 117–135.

Privat 2004

K.L. Privat. *Palaeoeconomy of the Eurasian Steppe: Biomolecular Studies*. PhD thesis. University of Oxford, 2004.

Rassamakin 1999

Y.Ya. Rassamakin. "The Eneolithic of the Black Sea Steppe: Dynamics of Cultural and Economic Development 4500–2300 BC". In *Late Prehistoric Exploitation of the Eurasian Steppe*. Ed. by M. Levine, Y.Ya. Rassamakin, A. Kislenko, and N. Tatarintseva. Cambridge, 1999, 59–182.

Rassamakin 2004

Y.Ya. Rassamakin. Die nordpontische Steppe in der Kupferzeit. Gräber aus der Mitte der 5. Jts. bis Ende des 4. Jts. v. Chr. Vol. 17. Archäologie in Eurasien. Berlin, 2004.

Rassamakin and Nikolova 2008

Y.Ya. Rassamakin and A.V. Nikolova. "Carpathian Imports and Imitations in Context of the Eneolithic and Early Bronze Age of the Black Sea Steppe Area". In *Import and Imitation in Archaeology*. Ed. by P.F. Biehl and Y.Ya. Rassamakin. Vol. 11. Schriften des Zentrums für Archäologie und Kulturgeschichte des Schwarzmeerraumes. Langenweißbach, 2008, 51–87.

Schoeninger and DeNiro 1984

M.J. Schoeninger and M.J. DeNiro. "Nitrogen and Carbon Isotopic Composition of Bone Collagen from Marine and Terrestrial Animals". *Geochimica et Cosmochimica Acta* 48 (1984), 625–639.

Scoryi 2010

S. Scoryi. "Die Skythen". In *Goldener Horizont.* 4000 *Jahre in der Ukraine*. Ed. by J. Leskovar and M.-Ch. Zingerle. Weitra, 2010, 68–71.

Sealy, Armstrong, and Schirre 1995

J. Sealy, R. Armstrong, and C. Schirre. "Beyond Lifetime Averages: Tracing Life Histories through Isotopic Analysis of Different Calcified Tissues from Archaeological Human Skeletons". *Antiquity* 69 (1995), 290–300.

Sharp 2007

Z. Sharp. *Principles of Stable Isotope Geochemistry*. Upper Saddle River and New York, 2007.

Shishlina, Sevastyanov, and Hedges 2012

N. Shishlina, V. Sevastyanov, and R.E.M. Hedges. "Isotope Ratio Study of Bronze Age Samples from the Eurasian Caspian Steppes". In *Population Dynamics in Prehistory and Early History. New Approaches Using Stable Isotopes and Genetics*. Ed. by E. Kaiser, J. Burger, and W. Schier. Vol. 5. Topoi – Berlin Studies of the Ancient World. Berlin, 2012, 177–198.

Shishlina 2008

N.I. Shishlina. *Reconstruction of the Bronze Age of the Caspian Steppes: Life Styles and Life Ways of Pastoral Nomads*. BAR International Series 1876. Oxford, 2008.

Shishlina, Gak, and Borisov 2008

N.I. Shishlina, E.I. Gak, and A.V. Borisov. "Nomadic Sites of the South Yergueni Hills on the Eurasian Steppe: Models of Seasonal Occupation and Production". In *The Archaeology of Mobility. Old World and New World Nomadism.* Ed. by H. Barnard and W. Wendrich. Vol. 4. Cotsen Advanced Seminars. Los Angeles, 2008, 230–249.

Ślusarska 2006

K. Ślusarska. Funeral Rites of the Catacomb Community: 2800–1900 BC. Ritual, Thanatology and Geographical Origins. Baltic-Pontic Studies 13. Poznań, 2006.

Stevens, Jacobi, and Higham 2010

R.E. Stevens, R.M. Jacobi, and T.F.G. Higham. "Reassessing the Diet of Upper Palaeolithic Humans from Gough's Cave and Sun Hole, Cheddar Gorge, Somerset, UK". *Journal of Archaeological Science* 37 (2010), 52–61.

Tütken 2010

Th. Tütken. "Die Isotopenanalyse fossiler Skelettreste – Bestimmung der Herkunft und Mobilität von Menschen und Tieren". In *Anthropologie, Isotopie und DNA – biographische Annäherung an namenlose vorgeschichtliche Skelette*. Ed. by H. Meller and K.W. Alt. Vol. 3. Tagungen des Landesmuseums für Vorgeschichte Halle. Halle (Saale), 2010, 33–51.

Tütken, Vennemann, and Pfretzschner 2004

Th. Tütken, T.W. Vennemann, and H.-U. Pfretzschner. "Analyse stabiler und radiogener Isotope in archäologischem Skelettmaterial: Herkunftsbestimmung des karolingischen Maultiers von Frankenthal und Vergleich mit spätpleistozänen Großsäugerknochen aus den Rheinablagerungen". *Prähistorische Zeitschrift* 71 (2004), 89–110.

Weninger et al. 2009

B. Weninger, L. Clare, E.J. Rohling, O. Bar-Yosef, U. Bohner, M. Budja, M. Bundschuh, A. Feurdean, H.-G. Gebel, O. Joris, J. Linstadter, P. Mayewski, T. Muhlenbruch, A. Reingruber, G. Rollefson, D. Schyle, L. Thissen, H. Todorova, and Ch. Zielhofer. "The Impact of Rapid Climate Change on Prehistoric Societies during the Holocene in the Eastern Mediterranean". *Documenta Praehistorica* 36 (2009), 7–59.

Wright and Schwarcz 1998

L.E. Wright and H.P. Schwarcz. "Stable Carbon and Oxygen Isotopes in Human Tooth Enamel: Identifying Breastfeeding and Weaning in Prehistory". *American Journal of Physical Anthropology* 106 (1998), 1–18.

Claudia Gerling

2000–2006 studied Prehistory, Classical Archaeology and Art History at the Julius-Maximilians-University Würzburg, the University of Vienna and the Instituto Universitario Suor Orsola Benincasa Naples. 2008–2012 Doctoral studies at the Institute of Prehistoric Archaeology at the Free University Berlin with a research stay at the Department of Archaeology and Anthropology at the University of Bristol. Research interests: Early Neolithic in Central Europe, Eneolithic and Early Bronze Age in Western Eurasia, isotope analysis.

2000–2006 Studium der Vor- und Frühgeschichtlichen Archäologie, Klassischen Archäologie und Kunstgeschichte an der Julius-Maximilians-Universität Würzburg, der Universität Wien und dem Instituto Universitario Suor Orsola Benincasa Neapel. 2008–2012 Promotionsstudium am Institut für Prähistorische Archäologie der Freien Universität Berlin mit einem Forschungsaufenthalt am Department of Archaeology and Anthropology der University of Bristol. Forschungsinteressen: Frühneolithikum in Mitteleuropa, Äneolithikum und Frühbronzezeit im westlichen Eurasien, Isotopenanalysen.

Claudia Gerling Integrative Prähistorische und Naturwissenschaftliche Archäologie (IPNA) University of Basel Spalenring 145 4055 Basel, Switzerland claudia.gerling@unibas.ch